WEEKLY CRIME / CFS COMPARISON REPORT

This report covers periods:

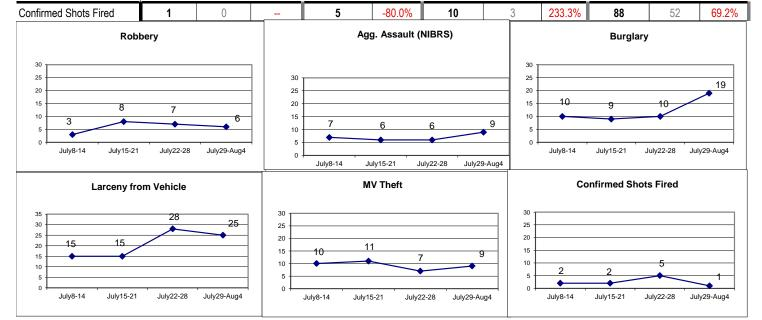
Current Week 7/29/2019 8/4/2019 (Monday-Sunday) to **Prior Week** 7/22/2019 to 7/28/2019 (Prior Week) Last 4 Weeks 7/8/2019 to 8/4/2019 (28 Day Period) Year to Date (YTD) 1/1/2019 8/4/2019 to

NEW HAVEN
POLICE
CONN.

Each period is compared to the same period in the previous year.

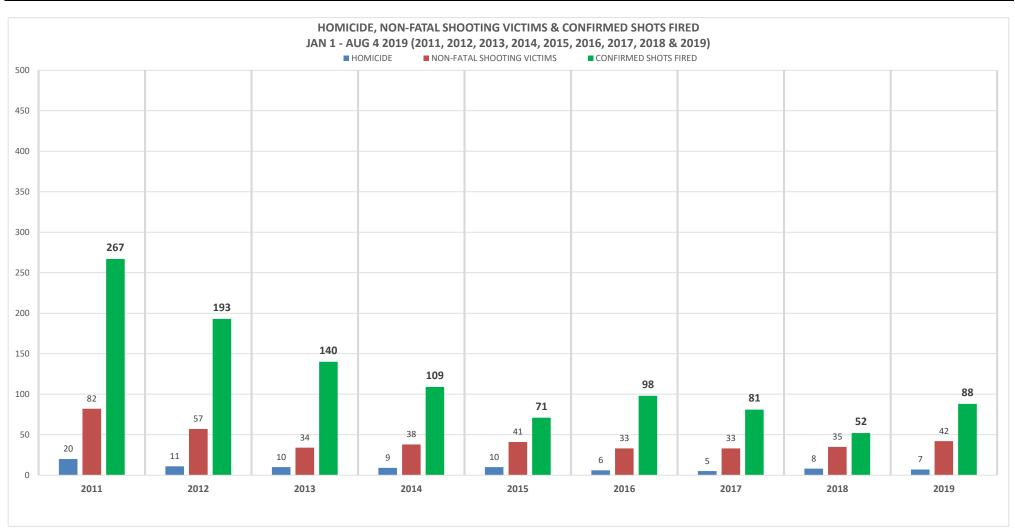
Citywide

<u>-</u>					Inci	dent Reports	i				
	V	Veek to Dat	е	Prior \	Week		28 days		Y	ear to Date	
VIOLENT CRIME:	2019	2018	Cng	2019	Cng	2019	2018	Cng	2019	2018	Cng
Murder Victims	0	0		0		0	0		7	8	-12.5%
Felony Sex. Assault	0	2	-100.0%	1	-100.0%	3	6	-50.0%	26	33	-21.2%
Robbery with Firearm	1	4	-75.0%	4	-75.0%	8	18	-55.6%	53	61	-13.1%
Other Robbery	5	5	0.0%	3	66.7%	16	17	-5.9%	97	118	-17.8%
Assault with Firearm Victims	4	3	33.3%	1	300.0%	7	4	75.0%	42	35	20.0%
Agg. Assault (NIBRS)	9	15	-40.0%	6	50.0%	28	48	-41.7%	315	323	-2.5%
Total:	19	29	-34.5%	15	26.7%	62	93	-33.3%	540	578	-6.6%
PROPERTY CRIME:											
Burglary	19	13	46.2%	10	90.0%	48	43	11.6%	328	382	-14.1%
MV Theft	9	20	-55.0%	7	28.6%	37	58	-36.2%	352	370	-4.9%
Larceny from Vehicle	25	33	-24.2%	28	-10.7%	83	101	-17.8%	487	584	-16.6%
Other Larceny	44	55	-20.0%	52	-15.4%	182	226	-19.5%	1,465	1,495	-2.0%
Total:	97	121	-19.8%	97	0.0%	350	428	-18.2%	2,632	2,831	-7.0%
OTHER CRIME:											
Simple Assault	15	31	-51.6%	15	0.0%	68	155	-56.1%	913	1,211	-24.6%
Prostitution	0	0		0		0	1	-100.0%	2	5	-60.0%
Drugs & Narcotics	16	35	-54.3%	21	-23.8%	63	160	-60.6%	690	937	-26.4%
Vandalism	34	43	-20.9%	36	-5.6%	141	153	-7.8%	1,220	1,271	-4.0%
Intimidation/Threatening-no t	43	30	43.3%	42	2.4%	143	83	72.3%	850	695	22.3%
Weapons Violation	3	11	-72.7%	5	-40.0%	15	45	-66.7%	250	245	2.0%
Total:	111	150	-26.0%	119	-6.7%	430	597	-28.0%	3,925	4,364	-10.1%
Motor Vehicle Stops	231	362	-36.2%	221	4.5%	1047	1535	-31.8%	7,078	11,540	-38.7%



JAN 1 TO AUG 4 COMPARISON (2011, 2012, 2013, 2014, 2015, 2016, 2017, 2018 & 2019)

										% CHANGE
	2011	2012	2013	2014	2015	2016	2017	2018	2019	2011 & 2019
HOMICIDE	20	11	10	9	10	6	5	8	7	-65.0%
% Change (2011-2012), (2012-2013), (2013-2014), (2014-2015, (2015-2016), (2016-2017), (2017-2018), (2018-2019)(2011-2019)		-45.0%	-9.1%	-10.0%	11.1%	-40.0%	-16.7%	60.0%	-12.5%	
NON-FATAL SHOOTING VICTIMS	82	57	34	38	41	33	33	35	42	-48.8%
% Change (2011-2012), (2012-2013), (2013-2014), (2014-2015, (2015-2016), (2016-2017), (2017-2018), (2018-2019)(2011-2019)		-30.5%	-40.4%	11.8%	7.9%	-19.5%	0.0%	6.1%	20.0%	
CONFIRMED SHOTS FIRED	267	193	140	109	71	98	81	52	88	-67.0%
% Change (2011-2012), (2012-2013), (2013-2014), (2014-2015, (2015-2016), (2016-2017), (2017-2018), (2018-2019)(2011-2019)		-27.7%	-27.5%	-22.1%	-34.9%	38.0%	-17.3%	-35.8%	69.2%	



Current Week Prior Week Last 4 Weeks 7/29/2019 7/22/2019 7/8/2019 1/1/2019 to 8/4/2019 to 7/28/2019 to 8/4/2019 to 8/4/2019 (Monday-Sunday) (Prior Week) (28 Day Period)

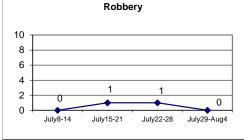


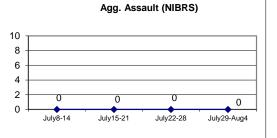
Year to Date (YTD) 1/1/2019
Each period is compared to the same period in the previous year.

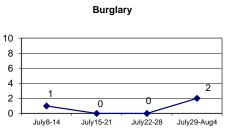
DISTRICT 1 - DOWNTOWN

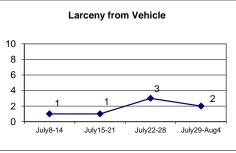
Incident Reports

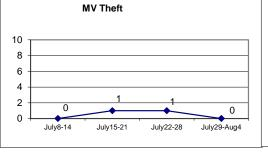
		Week to Date	e	Prior	Week		28 days			Year to Dat	e
VIOLENT CRIME:	2019	2018	Cng	2019	Cng	2019	2018	Cng	2019	2018	Cng
Murder Victims	0	0		0		0	0		0	0	
Felony Sex. Assault	0	0		0		0	1	-100.0%	3	3	0.0%
Robbery with Firearm	0	0		0		0	0		2	2	0.0%
Other Robbery	0	0		1	-100.0%	2	2	0.0%	8	9	-11.1%
Assault with Firearm Victims	0	0		0		0	0		0	0	
Agg. Assault (NIBRS)	0	2	-100.0%	0		0	3	-100.0%	16	18	-11.1%
Total:	0	2	-100.0%	1	-100.0%	2	6	-66.7%	29	32	-9.4%
PROPERTY CRIME:											
Burglary	2	3	-33.3%	0		3	6	-50.0%	28	32	-12.5%
MV Theft	0	2	-100.0%	1	-100.0%	2	4	-50.0%	23	26	-11.5%
Larceny from Vehicle	2	4	-50.0%	3	-33.3%	7	13	-46.2%	73	63	15.9%
Other Larceny	2	8	-75.0%	9	-77.8%	22	39	-43.6%	209	225	-7.1%
Total:	6	17	-64.7%	13	-53.8%	34	62	-45.2%	333	346	-3.8%
OTHER CRIME:											
Simple Assault	1	4	-75.0%	2	-50.0%	5	14	-64.3%	86	98	-12.2%
Prostitution	0	0		0		0	0		0	0	
Drugs & Narcotics	1	4	-75.0%	0		4	11	-63.6%	40	64	-37.5%
Vandalism	2	5	-60.0%	6	-66.7%	15	9	66.7%	111	111	0.0%
Intimidation/Threatening	1	2	-50.0%	2	-50.0%	10	5	100.0%	55	38	44.7%
Weapons Violation	0	0		0		0	1	-100.0%	6	8	-25.0%
Total:	5	15	-66.7%	10	-50.0%	34	40	-15.0%	298	319	-6.6%
Motor Vehicle Stops	12	23	-47.8%	22	-45.5%	127	234	-45.7%	1191	2085	-42.9%
Confirmed Shots Fired	0	0		0		0	0		1	0	

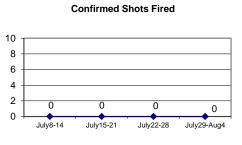


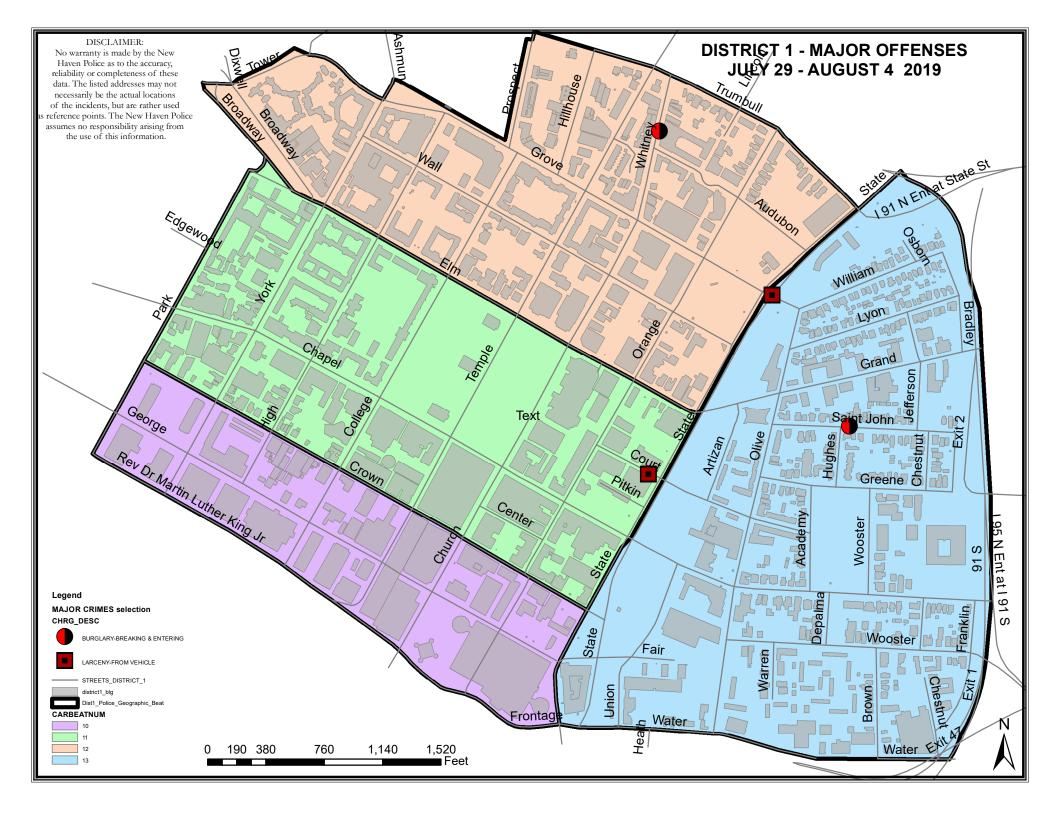












DISTRICT 1 - MAJOR OFFENSES BETWEEN JULY 29 AND AUGUST 4 2019

CASE#	CHRG_DESC	PREM_DESC	ADDRESS	DATE	TIME	DOW	DIST
19030250	BURGLARY-BREAKING & ENTERING	RESIDENCE/HOME	277 SAINT JOHN ST	20190801	1944	THU	1
19030479	BURGLARY-BREAKING & ENTERING	DEPARTMENT/DISCOUNT STORE	55 WHITNEY AVE	20190802	2200	FRI	1
19029817	LARCENY-FROM VEHICLE	RESIDENCE/HOME	116 COURT ST	20190730	0523	TUE	1
19030191	LARCENY-FROM VEHICLE	STREET/HIGHWAY/ALLEYWAY	GROVE ST & STATE ST	20190801	1427	THU	1

WEEKLY CRIME / CFS COMPARISON REPORT

This report covers periods:

Current Week 7/29/2019 8/4/2019 (Monday-Sunday) to **Prior Week** 7/22/2019 7/28/2019 (Prior Week) to Last 4 Weeks (28 Day Period) 7/8/2019 to 8/4/2019 Year to Date (YTD) 1/1/2019 8/4/2019 to

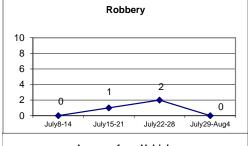


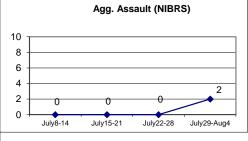
Each period is compared to the same period in the previous year.

DISTRICT 2 - WESTVILLE

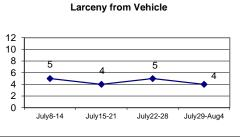
Incident	Reports
----------	---------

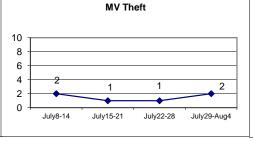
	W	eek to Date		Prior	· Week	dent Neport	28 days		Y	ear to Date	
VIOLENT CRIME:	2019	2018	Cng	2019	Cng	2019	2018	Cng	2019	2018	Cng
Murder Victims	0	0		0		0	0		0	3	-100.0%
Felony Sex. Assault	0	2	-100.0%	0		0	2	-100.0%	2	6	-66.7%
Robbery with Firearm	0	0		1	-100.0%	1	1	0.0%	5	5	0.0%
Other Robbery	0	0		1	-100.0%	2	2	0.0%	6	7	-14.3%
Assault with Firearm Victims	1	0		0		1	0		3	7	-57.1%
Agg. Assault (NIBRS)	2	0		0		2	4	-50.0%	23	30	-23.3%
Total:	3	2	50.0%	2	50.0%	6	9	-33.3%	39	58	-32.8%
PROPERTY CRIME:											
Burglary	2	0		4	-50.0%	8	4	100.0%	56	43	30.2%
MV Theft	2	3	-33.3%	1	100.0%	6	8	-25.0%	37	39	-5.1%
Larceny from Vehicle	4	5	-20.0%	5	-20.0%	18	11	63.6%	69	66	4.5%
Other Larceny	6	7	-14.3%	5	20.0%	18	24	-25.0%	155	145	6.9%
Total:	14	15	-6.7%	15	-6.7%	50	47	6.4%	317	293	8.2%
OTHER CRIME:											
Simple Assault	0	3	-100.0%	2	-100.0%	6	14	-57.1%	81	93	-12.9%
Prostitution	0	0		0		0	0		2	0	
Drugs & Narcotics	1	4	-75.0%	4	-75.0%	6	12	-50.0%	36	23	56.5%
Vandalism	4	5	-20.0%	7	-42.9%	21	21	0.0%	169	146	15.8%
Intimidation/Threatening	2	4	-50.0%	8	-75.0%	13	10	30.0%	86	64	34.4%
Weapons Violation	0	0		1	-100.0%	3	2	50.0%	23	24	-4.2%
Total:	7	16	-56.3%	22	-68.2%	49	59	-16.9%	397	350	13.4%
Motor Vehicle Stops	63	45	40.0%	7	800.0%	96	69	39.1%	327	508	-35.6%
Confirmed Shots Fired	0	0		1	-100.0%	2	0		11	3	266.7%



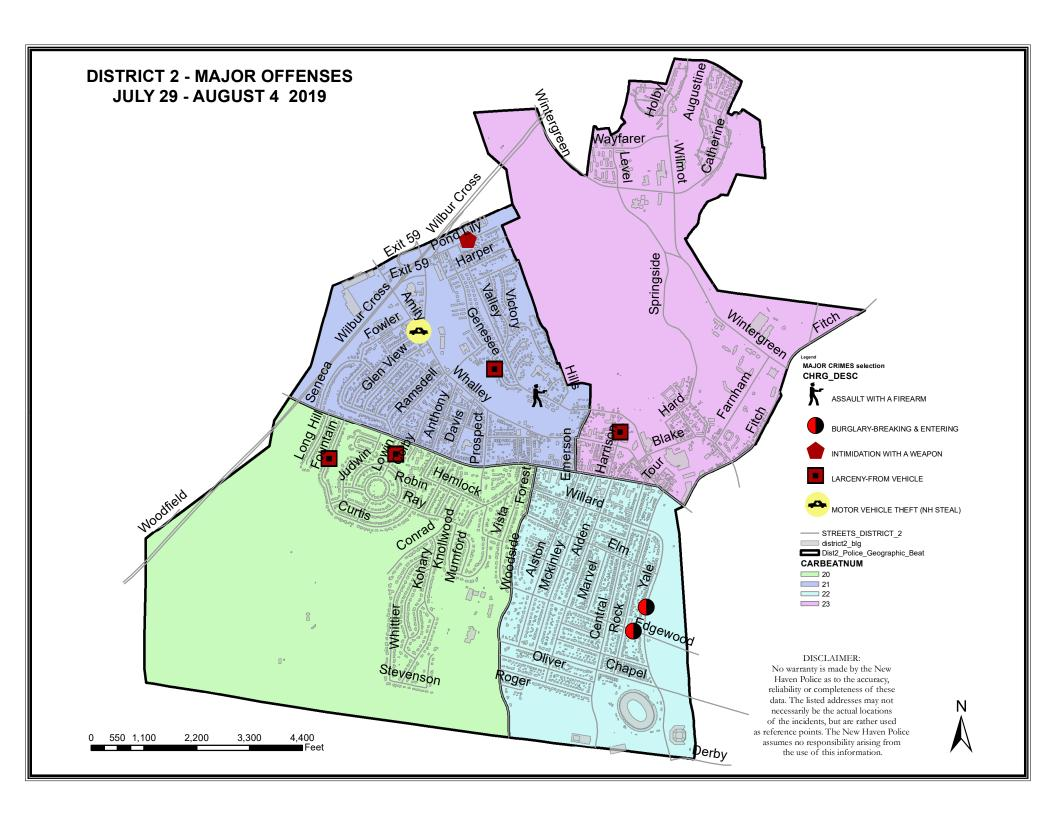












DISTRICT 2 - MAJOR OFFENSES BETWEEN JULY 29 AND AUGUST 4 2019

CASE#	CHRG_DESC	PREM_DESC	ADDRESS	DATE	TIME	DOW	DIST
19030332	ASSAULT WITH A FIREARM	FIELD/WOODS	256 VALLEY ST	20190802	1144	FRI	2
19030033	BURGLARY-BREAKING & ENTERING	RESIDENCE/HOME	740 EDGEWOOD AVE	20190731	1753	WED	2
19030031	BURGLARY-BREAKING & ENTERING	RESIDENCE/HOME	334 YALE AVE	20190731	1733	WED	2
19030127	INTIMIDATION WITH A WEAPON	HOTEL/MOTEL/ETC	100 POND LILY AVE, 207	20190801	1207	THU	2
19030189	LARCENY-FROM VEHICLE	RESIDENCE/HOME	81 FOUNTAIN TER	20190801	1412	THU	2
19029867	LARCENY-FROM VEHICLE	RESIDENCE/HOME	116 PARKSIDE DR	20190730	1400	TUE	2
19029963	LARCENY-FROM VEHICLE	RESIDENCE/HOME	104 HARRISON ST	20190731	1133	WED	2
19030000	LARCENY-FROM VEHICLE	RESIDENCE/HOME	125 LOWIN AVE	20190731	1305	WED	2
19030107	MOTOR VEHICLE THEFT (NH STEAL)	COMMERCIAL/OFFICE BLDG	2 AMITY RD	20190801	0859	THU	2
19030108	MOTOR VEHICLE THEFT (NH STEAL)	COMMERCIAL/OFFICE BLDG	2 AMITY RD	20190801	0935	THU	2

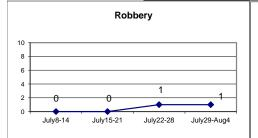
Current Week 7/29/2019 to 8/4/2019 (Monday-Sunday) **Prior Week** 7/22/2019 to 7/28/2019 (Prior Week) Last 4 Weeks (28 Day Period) 7/8/2019 to 8/4/2019 Year to Date (YTD) 1/1/2019 8/4/2019 to

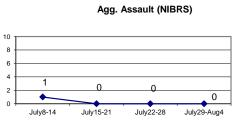


Each period is compared to the same period in the previous year.

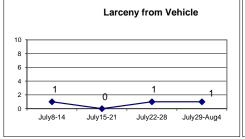
DISTRICT 3 - HILL SOUTH

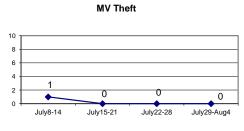
		Week to Da	te	Prior	Week	·	28 days			Year to Date			
VIOLENT CRIME:	2019	2018	Cng	2019	Cng	2019	2018	Cng	2019	2018	Cng		
Murder Victims	0	0		0		0	0		1	0			
Felony Sex. Assault	0	0		0		1	0		5	5	0.0%		
Robbery with Firearm	0	0		0		0	0		12	3	300.0%		
Other Robbery	1	1	0.0%	1	0.0%	2	1	100.0%	11	7	57.1%		
Assault with Firearm Victims	0	1	-100.0%	0		0	1	-100.0%	2	1	100.0%		
Agg. Assault (NIBRS)	0	2	-100.0%	0		1	6	-83.3%	32	23	39.1%		
Total:	1	4	-75.0%	1	0.0%	4	8	-50.0%	63	39	61.5%		
PROPERTY CRIME:													
Burglary	4	4	0.0%	0		7	7	0.0%	33	33	0.0%		
MV Theft	0	1	-100.0%	0		1	5	-80.0%	30	34	-11.8%		
Larceny from Vehicle	1	3	-66.7%	1	0.0%	3	7	-57.1%	32	43	-25.6%		
Other Larceny	9	5	80.0%	4	125.0%	24	17	41.2%	109	117	-6.8%		
Total:	14	13	7.7%	5	180.0%	35	36	-2.8%	204	227	-10.1%		
OTHER CRIME:													
Simple Assault	3	3	0.0%	2	50.0%	7	21	-66.7%	105	138	-23.9%		
Prostitution	0	0		0		0	0		0	3	-100.0%		
Drugs & Narcotics	4	4	0.0%	7	-42.9%	12	38	-68.4%	101	157	-35.7%		
Vandalism	2	5	-60.0%	1	100.0%	9	20	-55.0%	114	135	-15.6%		
Intimidation/Threatening	2	4	-50.0%	6	-66.7%	18	12	50.0%	111	93	19.4%		
Weapons Violation	1	0		0		2	4	-50.0%	34	29	17.2%		
Total:	12	16	-25.0%	16	-25.0%	48	95	-49.5%	465	555	-16.2%		
Motor Vehicle Stops	4	38	-89.5%	19	-78.9%	111	101	9.9%	664	912	-27.2%		
Confirmed Shots Fired	0	0		0		1	1	0.0%	16	6	166.7%		

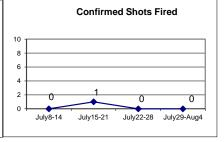


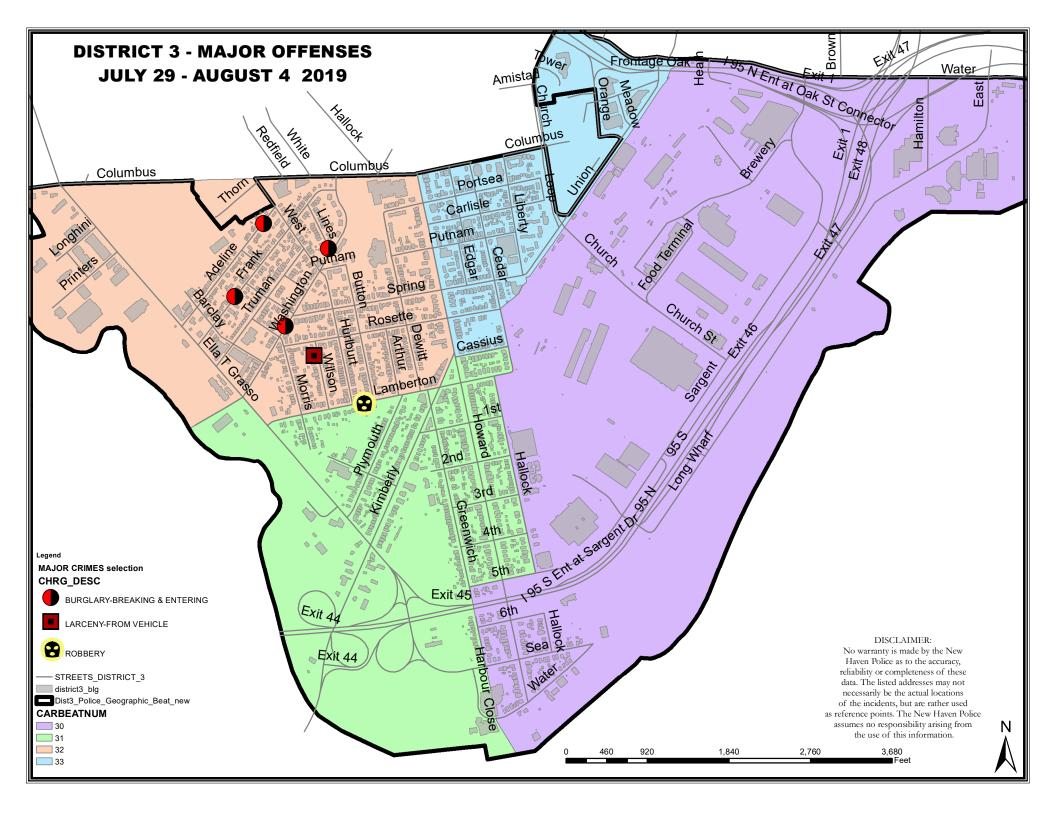












DISTRICT 3 - MAJOR OFFENSES BETWEEN JULY 29 AND AUGUST 4 2019

CASE#	CHRG_DESC	PREM_DESC	ADDRESS	DATE	TIME	DOW	DIST
19029327	BURGLARY-BREAKING & ENTERING	RESIDENCE/HOME	161 FRANK ST, FL01	20190729	0950	MON	3
19029748	BURGLARY-BREAKING & ENTERING	RESIDENCE/HOME	22 ADELINE ST	20190729	1420	MON	3
19030056	BURGLARY-BREAKING & ENTERING	RESIDENCE/HOME	6 LINES ST, FL02	20190731	1857	WED	3
19030039	BURGLARY-BREAKING & ENTERING	RESIDENCE/HOME	679 WASHINGTON AVE, FL01	20190731	1730	WED	3
19029861	LARCENY-FROM VEHICLE	RESIDENCE/HOME	58 WILSON ST	20190730	1224	TUE	3
19030188	ROBBERY	RESIDENCE/HOME	116 LAMBERTON ST	20190801	1350	THU	3

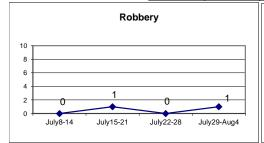
(Monday-Sunday) **Current Week** 7/29/2019 8/4/2019 to **Prior Week** 7/22/2019 7/28/2019 (Prior Week) to Last 4 Weeks 7/8/2019 8/4/2019 (28 Day Period) to Year to Date (YTD) 1/1/2019 to 8/4/2019

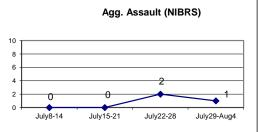


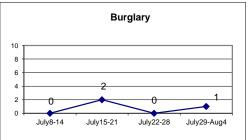
Each period is compared to the same period in the previous year.

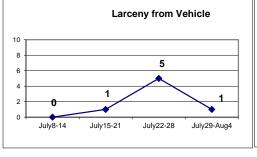
DISTRICT 4 - DWIGHT

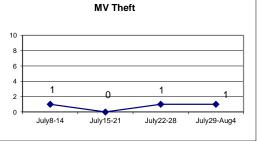
	V	Veek to Dat	e	Prior	Week		28 days		,	Year to Dat	te
VIOLENT CRIME:	2019	2018	Cng	2019	Cng	2019	2018	Cng	2019	2018	Cng
Murder Victims	0	0		0		0	0		0	1	-100.0%
Felony Sex. Assault	0	0		1	-100.0%	1	0		2	2	0.0%
Robbery with Firearm	0	0		0		0	2	-100.0%	2	10	-80.0%
Other Robbery	1	1	0.0%	0		2	1	100.0%	15	18	-16.7%
Assault with Firearm Victims	1	0		0		1	0		5	1	400.0%
Agg. Assault (NIBRS)	1	0		2	-50.0%	3	3	0.0%	35	37	-5.4%
Total:	3	1	200.0%	3	0.0%	7	6	16.7%	59	69	-14.5%
PROPERTY CRIME:											
Burglary	1	0		0		3	3	0.0%	30	29	3.4%
MV Theft	1	4	-75.0%	1	0.0%	3	8	-62.5%	34	31	9.7%
Larceny from Vehicle	1	3	-66.7%	5	-80.0%	7	8	-12.5%	48	46	4.3%
Other Larceny	3	13	-76.9%	6	-50.0%	20	39	-48.7%	183	229	-20.1%
Total:	6	20	-70.0%	12	-50.0%	33	58	-43.1%	295	335	-11.9%
OTHER CRIME:											
Simple Assault	1	2	-50.0%	0		6	14	-57.1%	92	152	-39.5%
Prostitution	0	0		0		0	0		0	0	
Drugs & Narcotics	1	5	-80.0%	0		7	21	-66.7%	79	130	-39.2%
Vandalism	3	3	0.0%	7	-57.1%	16	15	6.7%	127	127	0.0%
Intimidation/Threatening	7	6	16.7%	6	16.7%	17	14	21.4%	83	80	3.8%
Weapons Violation	0	0		0		0	4	-100.0%	19	29	-34.5%
Total:	12	16	-25.0%	13	-7.7%	46	68	-32.4%	400	518	-22.8%
Motor Vehicle Stops	5	39	-87.2%	25	-80.0%	75	209	-64.1%	551	1336	-58.8%
Confirmed Shots Fired	1	0		1	0.0%	3	0		8	4	100.0%



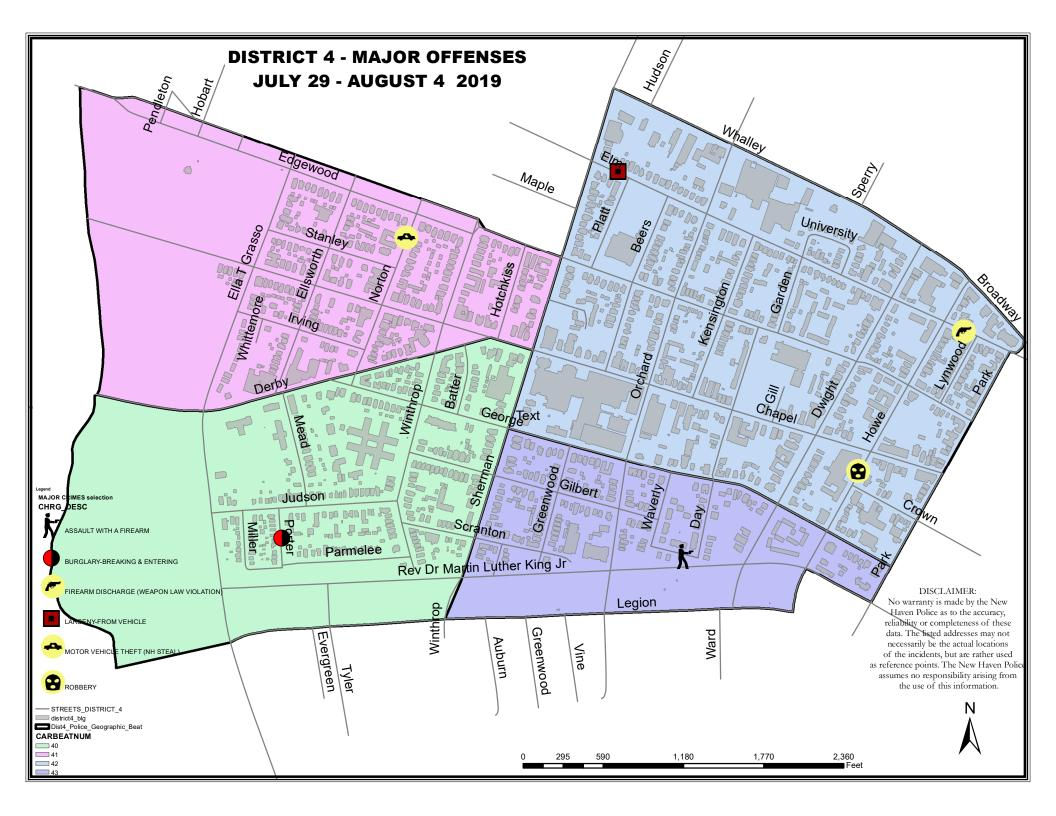












DISTRICT 4 - MAJOR OFFENSES BETWEEN JULY 29 AND AUGUST 4 2019

CASE#	CHRG_DESC	PREM_DESC	ADDRESS	DATE	TIME	DOW	DIST
19030453	ASSAULT WITH A FIREARM	STREET/HIGHWAY/ALLEYWAY	6 CONSTANCE BAKER MOTLEY ST	20190802	1952	FRI	4
19030736	BURGLARY-BREAKING & ENTERING	RESIDENCE/HOME	169 PORTER ST	20190804	2316	SUN	4
19030637	FIREARM DISCHARGE (WEAPON LAW VIO	STREET/HIGHWAY/ALLEYWAY	372 ELM ST	20190804	0235	SUN	4
19030006	LARCENY-FROM VEHICLE	STREET/HIGHWAY/ALLEYWAY	631 ELM ST	20190731	1502	WED	4
19030517	MOTOR VEHICLE THEFT (NH STEAL)	STREET/HIGHWAY/ALLEYWAY	90 NORTON ST, APTA1	20190803	0659	SAT	4
19030279	ROBBERY	STREET/HIGHWAY/ALLEYWAY	52 HOWE ST, APT444	20190801	2339	THU	4

Current Week 7/29/2019
Prior Week 7/22/2019
Last 4 Weeks 7/8/2019
Year to Date (YTD) 1/1/2019

7/29/2019 to 7/22/2019 to 7/8/2019 to 1/1/2019 to 8/4/2019 7/28/2019 8/4/2019 8/4/2019 (Monday-Sunday) (Prior Week) (28 Day Period)

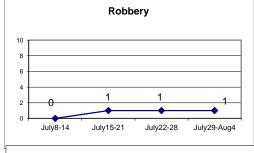


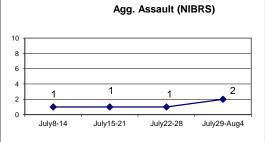
Each period is compared to the same period in the previous year.

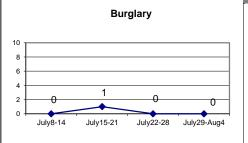
DISTRICT 5 - HILL NORTH

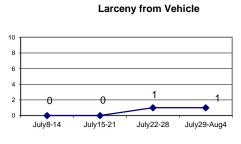
Incident Reports

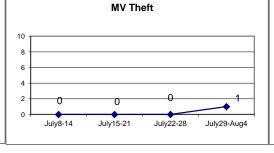
	1	Neek to Dat	е	Prior		ident Nepo	28 days		Year to Date			
VIOLENT CRIME:	2019	2018	Cng	2019	Cng	2019	2018	Cng	2019	2018	Cng	
Murder Victims	0	0		0		0	0		1	0		
Felony Sex. Assault	0	0		0		0	0		4	4	0.0%	
Robbery with Firearm	0	0		1	-100.0%	2	1	100.0%	6	5	20.0%	
Other Robbery	1	1	0.0%	0		1	4	-75.0%	7	7	0.0%	
Assault with Firearm Victims	0	0		0		1	0		3	0	-	
Agg. Assault (NIBRS)	2	2	0.0%	1	100.0%	5	4	25.0%	27	25	8.0%	
Total:	3	3	0.0%	2	50.0%	9	9	0.0%	48	41	17.1%	
PROPERTY CRIME:												
Burglary	0	0		0		1	2	-50.0%	10	21	-52.4%	
MV Theft	1	1	0.0%	0		1	4	-75.0%	21	15	40.0%	
Larceny from Vehicle	1	1	0.0%	1	0.0%	2	4	-50.0%	26	38	-31.6%	
Other Larceny	0	0		5	-100.0%	8	12	-33.3%	66	63	4.8%	
Total:	2	2	0.0%	6	-66.7%	12	22	-45.5%	123	137	-10.2%	
OTHER CRIME:											-	
Simple Assault	1	2	-50.0%	2	-50.0%	6	12	-50.0%	90	106	-15.1%	
Prostitution	0	0		0		0	0		0	0	-	
Drugs & Narcotics	1	2	-50.0%	2	-50.0%	4	8	-50.0%	64	71	-9.9%	
Vandalism	3	4	-25.0%	1	200.0%	7	18	-61.1%	70	89	-21.3%	
Intimidation/Threatening	0	2	-100.0%	2	-100.0%	6	6	0.0%	59	42	40.5%	
Weapons Violation	1	3	-66.7%	0		2	4	-50.0%	16	16	0.0%	
Total:	6	13	-53.8%	7	-14.3%	25	48	-47.9%	299	324	-7.7%	
Motor Vehicle Stops	9	32	-71.9%	24	-62.5%	114	111	2.7%	712	1040	-31.5%	
Confirmed Shots Fired	0	0		0		0	1	-100.0%	4	3	33.3%	

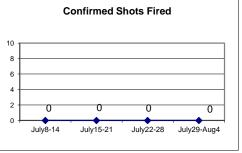


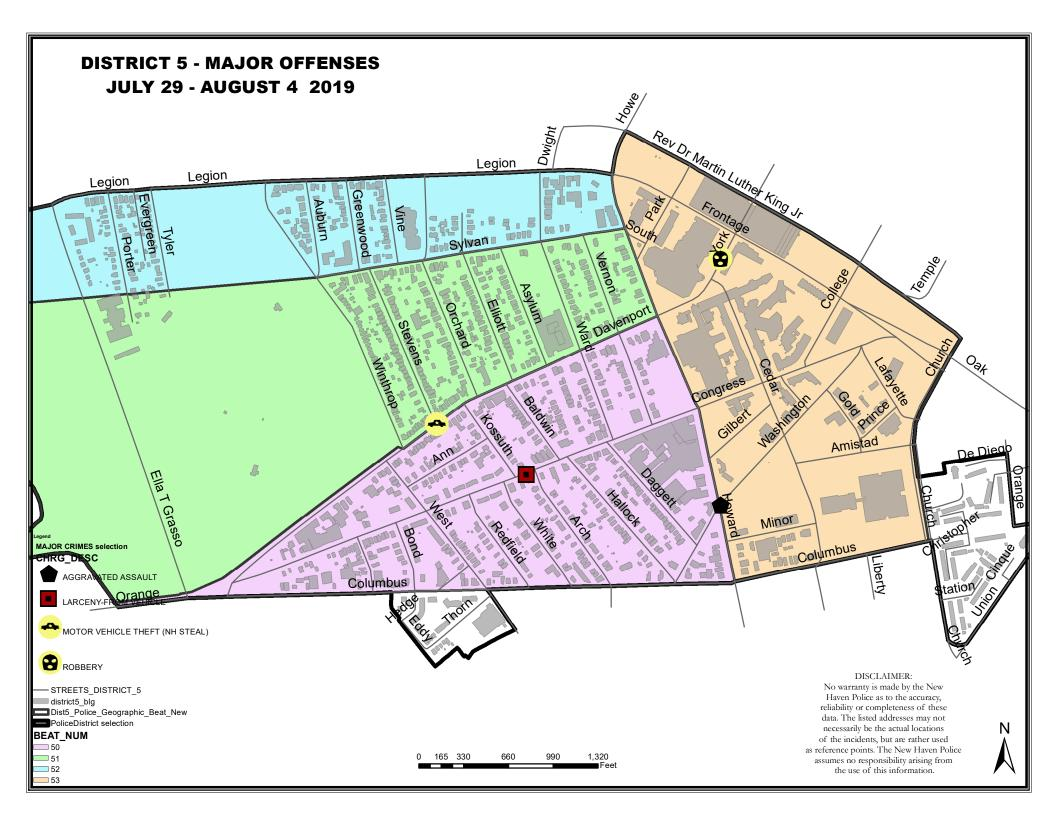












DISTRICT 5 - MAJOR OFFENSES BETWEEN JULY 29 AND AUGUST 4 2019

CASE#	CHRG_DESC	PREM_DESC	ADDRESS	DATE	TIME	DOW	DIST
19029957	AGGRAVATED ASSAULT	DRUG STORE/DR`S OFFICE/HOSPITA	20 YORK ST	20190731	0450	WED	5
19030549	AGGRAVATED ASSAULT	STREET/HIGHWAY/ALLEYWAY	HOWARD AVE & WASHINGTON A	20190803	1543	SAT	5
19029750	LARCENY-FROM VEHICLE	STREET/HIGHWAY/ALLEYWAY	650 CONGRESS AVE	20190729	1558	MON	5
19029723	MOTOR VEHICLE THEFT (NH STEAL)	STREET/HIGHWAY/ALLEYWAY	STEVENS ST & DAVENPORT AVE	20190729	1220	MON	5
19030292	ROBBERY	STREET/HIGHWAY/ALLEYWAY	20 YORK ST	20190802	0436	FRI	5

Current Week 7/29/2019 8/4/2019 (Monday-Sunday) to **Prior Week** 7/22/2019 7/28/2019 (Prior Week) to Last 4 Weeks 7/8/2019 8/4/2019 (28 Day Period) to Year to Date (YTD) 1/1/2019 to 8/4/2019

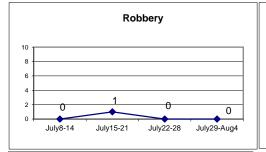


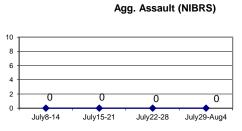
Each period is compared to the same period in the previous year.

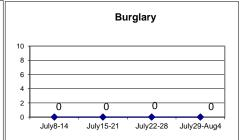
DISTRICT 6 - DIXWELL

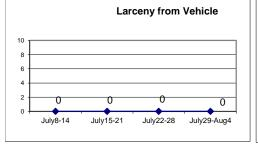
Incident Reports

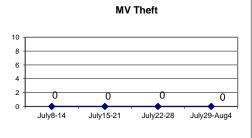
	W	eek to Da	ite	Prior	Week	ilcident ite	28 days		,	Year to Da	ite
VIOLENT CRIME:	2019	2018	Cng	2019	Cng	2019	2018	Cng	2019	2018	Cng
Murder Victims	0	0		0		0	0		0	1	-100.0%
Felony Sex. Assault	0	0		0		0	0		1	0	
Robbery with Firearm	0	0		0		0	2	-100.0%	1	3	-66.7%
Other Robbery	0	0		0		1	0		1	2	-50.0%
Assault with Firearm Victims	0	0		0		0	0		1	8	-87.5%
Agg. Assault (NIBRS)	0	1	-100.0%	0		0	1	-100.0%	7	16	-56.3%
Total:	0	1	-100.0%	0		1	3	-66.7%	11	30	-63.3%
PROPERTY CRIME:											
Burglary	0	1	-100.0%	0		0	2	-100.0%	5	10	-50.0%
MV Theft	0	0		0		0	5	-100.0%	10	10	0.0%
Larceny from Vehicle	0	0		0		0	2	-100.0%	4	17	-76.5%
Other Larceny	2	0		1	100.0%	3	3	0.0%	31	34	-8.8%
Total:	2	1	100.0%	1	100.0%	3	12	-75.0%	50	71	-29.6%
OTHER CRIME:											
Simple Assault	0	1	-100.0%	0		1	5	-80.0%	28	50	-44.0%
Prostitution	0	0		0		0	0		0	0	
Drugs & Narcotics	1	1	0.0%	1	0.0%	2	4	-50.0%	20	20	0.0%
Vandalism	1	2	-50.0%	1	0.0%	3	4	-25.0%	30	38	-21.1%
Intimidation/Threatening	1	0		2	-50.0%	4	2	100.0%	34	15	126.7%
Weapons Violation	0	0		0		0	2	-100.0%	12	17	-29.4%
Total:	3	4	-25.0%	4	-25.0%	10	17	-41.2%	124	140	-11.4%
Motor Vehicle Stops	5	4	25.0%	2	150.0%	23	22	4.5%	148	152	-2.6%
Confirmed Shots Fired	0	0		0		0	0		2	2	0.0%

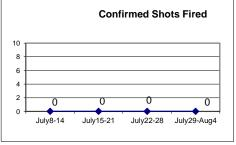


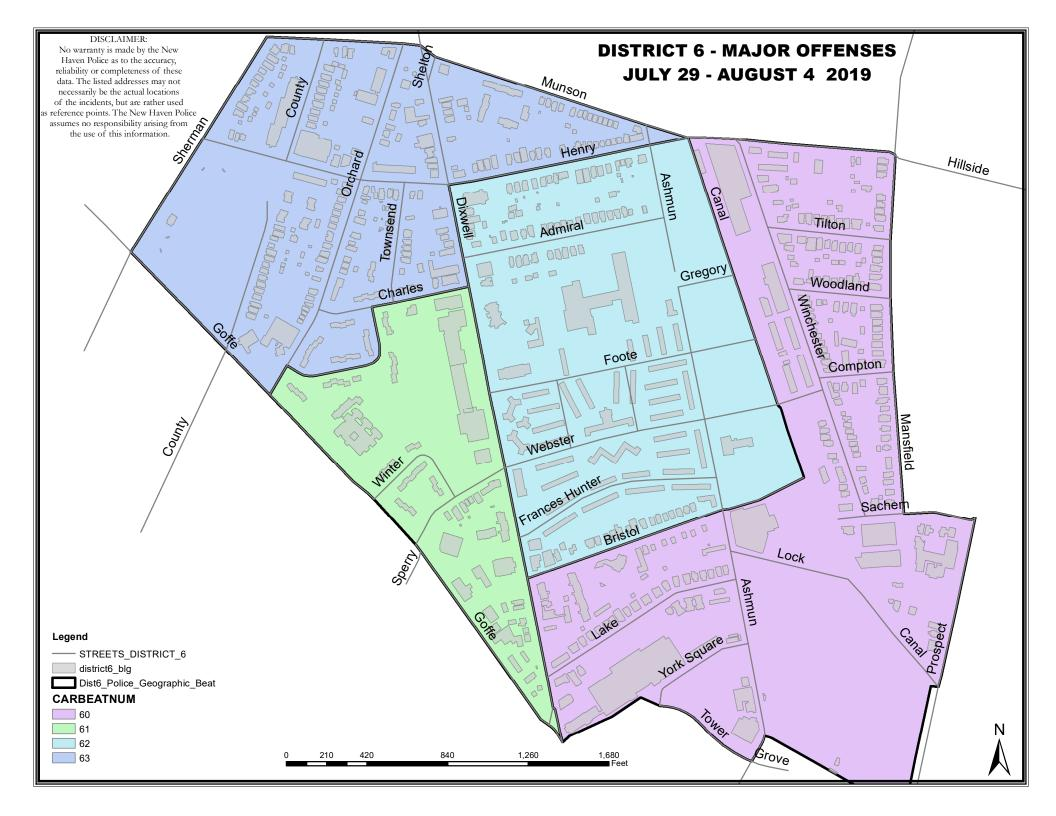












Current Week 7/29/2019 8/4/2019 (Monday-Sunday) to **Prior Week** 7/22/2019 7/28/2019 (Prior Week) to Last 4 Weeks 7/8/2019 8/4/2019 (28 Day Period) to Year to Date (YTD) 1/1/2019 8/4/2019 to

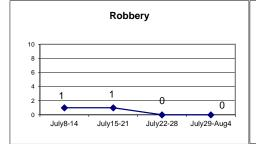


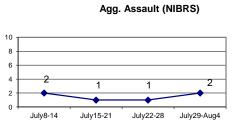
Each period is compared to the same period in the previous year.

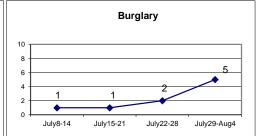
DISTRICT 7 - NEWHALLVILLE

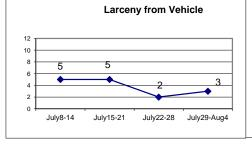
lnc			

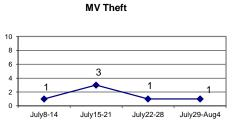
	V	leek to Da	te	Prior	Week		28 days			Year to Date		
VIOLENT CRIME:	2019	2018	Cng	2019	Cng	2019	2018	Cng	2019	2018	Cng	
Murder Victims	0	0		0		0	0		0	1	-100.0%	
Felony Sex. Assault	0	0		0		1	1	0.0%	4	6	-33.3%	
Robbery with Firearm	0	0		0		0	1	-100.0%	7	8	-12.5%	
Other Robbery	0	0		0		2	1	100.0%	8	20	-60.0%	
Assault with Firearm Victims	1	1	0.0%	1	0.0%	2	1	100.0%	12	5	140.0%	
Agg. Assault (NIBRS)	2	4	-50.0%	1	100.0%	6	8	-25.0%	46	54	-14.8%	
Total:	3	5	-40.0%	2	50.0%	11	12	-8.3%	77	94	-18.1%	
PROPERTY CRIME:												
Burglary	5	3	66.7%	2	150.0%	9	10	-10.0%	45	67	-32.8%	
MV Theft	1	3	-66.7%	1	0.0%	6	10	-40.0%	39	53	-26.4%	
Larceny from Vehicle	3	5	-40.0%	2	50.0%	15	18	-16.7%	84	102	-17.6%	
Other Larceny	7	5	40.0%	5	40.0%	23	27	-14.8%	143	143	0.0%	
Total:	16	16	0.0%	10	60.0%	53	65	-18.5%	311	365	-14.8%	
OTHER CRIME:												
Simple Assault	1	5	-80.0%	3	-66.7%	12	16	-25.0%	123	140	-12.1%	
Prostitution	0	0		0		0	0		0	0		
Drugs & Narcotics	0	3	-100.0%	4	-100.0%	7	15	-53.3%	64	85	-24.7%	
Vandalism	7	4	75.0%	2	250.0%	25	15	66.7%	184	191	-3.7%	
Intimidation/Threatening	5	2	150.0%	3	66.7%	17	9	88.9%	100	99	1.0%	
Weapons Violation	1	1	0.0%	1	0.0%	3	6	-50.0%	58	33	75.8%	
Total:	14	15	-6.7%	13	7.7%	64	61	4.9%	529	548	-3.5%	
Motor Vehicle Stops	42	32	31.3%	35	20.0%	165	131	26.0%	1174	1389	-15.5%	
Confirmed Shots Fired	0	0		2	-100.0%	3	1	200.0%	25	13	92.3%	



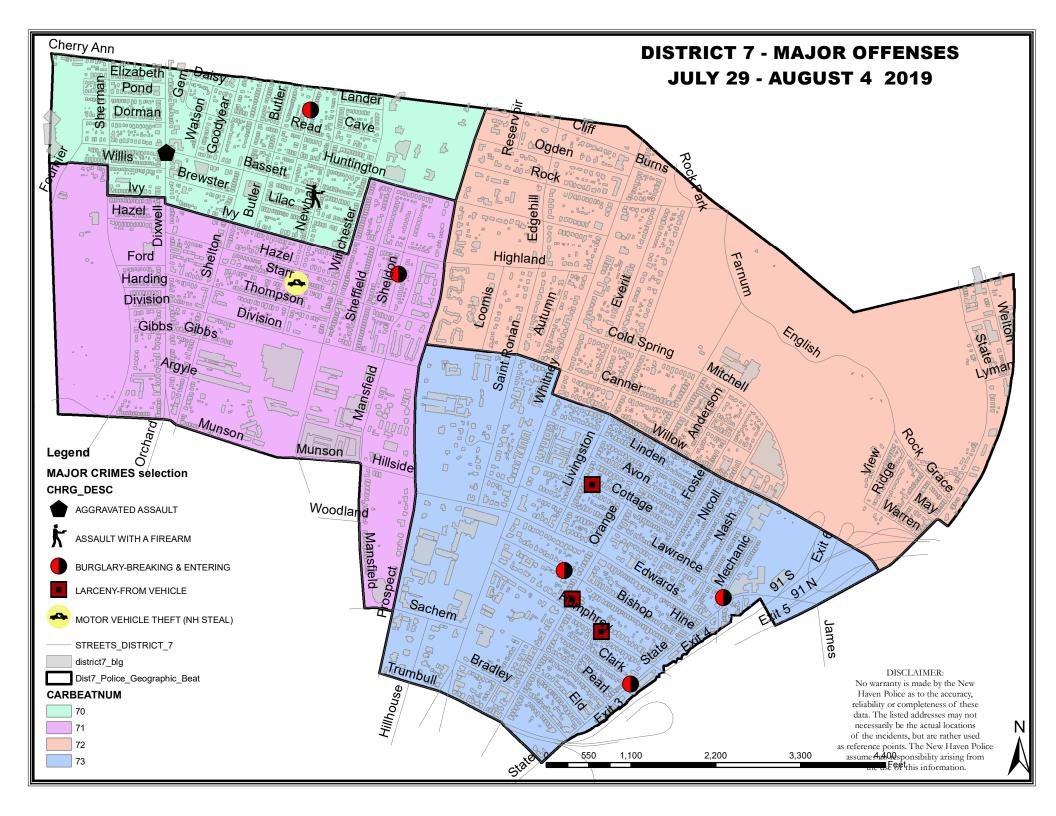












DISTRICT 7 - MAJOR OFFENSES BETWEEN JULY 29 AND AUGUST 4 2019

CASE#	CHRG_DESC	PREM_DESC	ADDRESS	DATE	TIME	DOW	DIST
19029958	AGGRAVATED ASSAULT	STREET/HIGHWAY/ALLEYWAY	705 DIXWELL AVE	20190731	0726	WED	7
19030669	ASSAULT WITH A FIREARM	RESIDENCE/HOME	258 NEWHALL ST	20190804	1320	SUN	7
19029698	BURGLARY-BREAKING & ENTERING	RESIDENCE/HOME	175 BISHOP ST	20190729	0807	MON	7
19029964	BURGLARY-BREAKING & ENTERING	RESTAURANT	14 MECHANIC ST	20190731	1030	WED	7
19030118	BURGLARY-BREAKING & ENTERING	RESIDENCE/HOME	51 SHELDON TER	20190801	1015	THU	7
19030591	BURGLARY-BREAKING & ENTERING	RESIDENCE/HOME	101 SHEPARD ST	20190803	2252	SAT	7
19030642	BURGLARY-BREAKING & ENTERING	BAR/NIGHT CLUB	860 STATE ST	20190804	0344	SUN	7
19029927	LARCENY-FROM VEHICLE	STREET/HIGHWAY/ALLEYWAY	93 COTTAGE ST, FL03	20190730	1845	TUE	7
19030215	LARCENY-FROM VEHICLE	RESIDENCE/HOME	319 HUMPHREY ST	20190801	1626	THU	7
19030411	LARCENY-FROM VEHICLE	RESIDENCE/HOME	595 ORANGE ST, APT1	20190802	0000	FRI	7
19030241	MOTOR VEHICLE THEFT (NH STEAL)	RESIDENCE/HOME	141 NEWHALL ST	20190801	1915	THU	7

WEEKLY CRIME / CFS COMPARISON REPORT

This report covers periods:

Current Week 7/29/2019 8/4/2019 (Monday-Sunday) to **Prior Week** 7/22/2019 7/28/2019 (Prior Week) to Last 4 Weeks (28 Day Period) 7/8/2019 8/4/2019 to Year to Date (YTD) 1/1/2019 8/4/2019 to

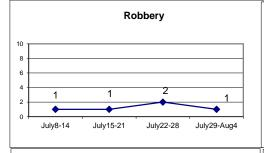


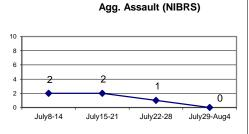
Each period is compared to the same period in the previous year.

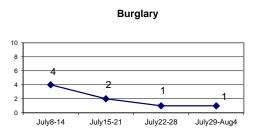
DISTRICT 8 - FAIR HAVEN

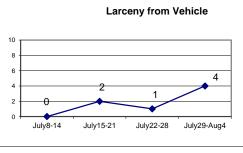
		. 1							- 4 -
ın	~ı	n	Δ	nt	$\boldsymbol{\nu}$	Δ	n	^	rts
	u	u	┖	IΙL	11	c	v	v	ιιo

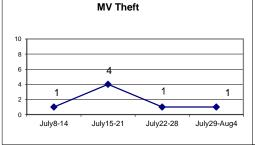
	V	Veek to Da	te	Prior	Week	ioident itej	28 days			Year to Date)
VIOLENT CRIME:	2019	2018	Cng	2019	Cng	2019	2018	Cng	2019	2018	Cng
Murder Victims	0	0		0		0	0		1	0	
Felony Sex. Assault	0	0		0		0	2	-100.0%	1	6	-83.3%
Robbery with Firearm	0	4	-100.0%	2	-100.0%	3	5	-40.0%	12	9	33.3%
Other Robbery	1	1	0.0%	0		2	3	-33.3%	22	24	-8.3%
Assault with Firearm Victims	0	0		0		1	1	0.0%	5	2	150.0%
Agg. Assault (NIBRS)	0	4	-100.0%	1	-100.0%	5	10	-50.0%	60	57	5.3%
Total:	1	9	-88.9%	3	-66.7%	11	21	-47.6%	101	98	3.1%
PROPERTY CRIME:											
Burglary	1	1	0.0%	1	0.0%	8	3	166.7%	51	47	8.5%
MV Theft	1	3	-66.7%	1	0.0%	7	4	75.0%	56	55	1.8%
Larceny from Vehicle	4	5	-20.0%	1	300.0%	7	7	0.0%	48	54	-11.1%
Other Larceny	6	9	-33.3%	6	0.0%	24	20	20.0%	156	160	-2.5%
Total:	12	18	-33.3%	9	33.3%	46	34	35.3%	311	316	-1.6%
OTHER CRIME:											
Simple Assault	6	5	20.0%	4	50.0%	15	28	-46.4%	159	194	-18.0%
Prostitution	0	0		0		0	0		0	1	-100.0%
Drugs & Narcotics	2	8	-75.0%	2	0.0%	9	39	-76.9%	143	218	-34.4%
Vandalism	6	6	0.0%	4	50.0%	16	23	-30.4%	166	144	15.3%
Intimidation/Threatening	9	3	200.0%	3	200.0%	22	8	175.0%	126	73	72.6%
Weapons Violation	0	5	-100.0%	1	-100.0%	3	10	-70.0%	38	27	40.7%
Total:	23	27	-14.8%	14	64.3%	65	108	-39.8%	632	657	-3.8%
Motor Vehicle Stops	12	30	-60.0%	13	-7.7%	59	122	-51.6%	668	1159	-42.4%
Confirmed Shots Fired	0	0		1	-100.0%	1	0		8	7	14.3%

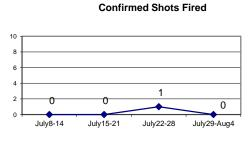


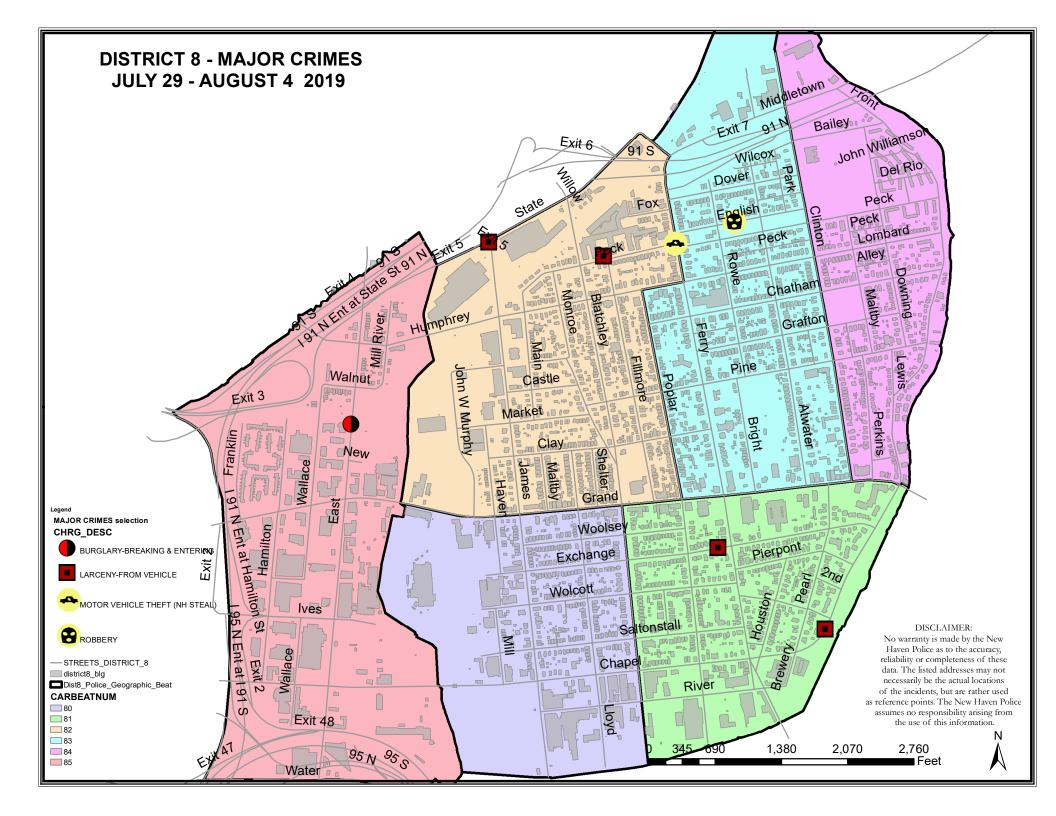












DISTRICT 8 - MAJOR OFFENSES BETWEEN JULY 29 AND AUGUST 4 2019

CASE#	CHRG_DESC	PREM_DESC	ADDRESS	DATE	TIME	DOW	DIST
19030660	BURGLARY-BREAKING & ENTERING	COMMERCIAL/OFFICE BLDG	438 EAST ST	20190804	1107	SUN	8
19029779	LARCENY-FROM VEHICLE	PARKING LOT / GARAGE	470 JAMES ST	20190729	1849	MON	8
19029954	LARCENY-FROM VEHICLE	PARKING LOT / GARAGE	173 EXCHANGE ST, FL01	20190730	2238	TUE	8
19030022	LARCENY-FROM VEHICLE	PARKING LOT / GARAGE	42 FRONT ST	20190731	1100	WED	8
19030103	LARCENY-FROM VEHICLE	PARKING LOT / GARAGE	315 PECK ST	20190801	0846	THU	8
19030631	MOTOR VEHICLE THEFT (NH STEAL)	STREET/HIGHWAY/ALLEYWAY	604 FERRY ST	20190803	2246	SAT	8
19030646	ROBBERY	RESIDENCE/HOME	179 ENGLISH ST	20190804	0614	SUN	8

Current Week 7/29/2019 8/4/2019 (Monday-Sunday) to **Prior Week** 7/22/2019 7/28/2019 (Prior Week) to Last 4 Weeks (28 Day Period) 7/8/2019 to 8/4/2019 Year to Date (YTD) 1/1/2019 8/4/2019 to

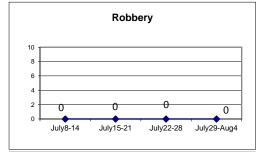


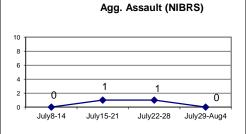
Each period is compared to the same period in the previous year.

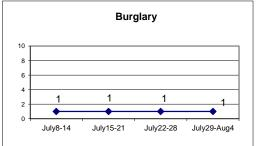
DISTRICT 9 - EAST SHORE

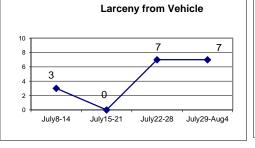
Incide	ent Re	ports
--------	--------	-------

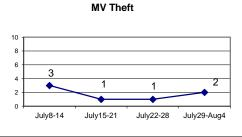
	1	Week to Da	te	Prior	Week	Toldoni Rop	28 days			Year to Date		
VIOLENT CRIME:	2019	2018	Cng	2019	Cng	2019	2018	Cng	2019	2018	Cng	
Murder Victims	0	0		0		0	0		1	1	0.0%	
Felony Sex. Assault	0	0		0		0	0		4	0		
Robbery with Firearm	0	0		0		0	4	-100.0%	2	7	-71.4%	
Other Robbery	0	1	-100.0%	0		0	2	-100.0%	8	15	-46.7%	
Assault with Firearm Victims	0	0		0		0	0		4	4	0.0%	
Agg. Assault (NIBRS)	0	0		1	-100.0%	2	4	-50.0%	37	35	5.7%	
Total:	0	1	-100.0%	1	-100.0%	2	10	-80.0%	56	62	-9.7%	
PROPERTY CRIME:												
Burglary	1	1	0.0%	1	0.0%	4	4	0.0%	46	69	-33.3%	
MV Theft	2	2	0.0%	1	100.0%	7	4	75.0%	63	59	6.8%	
Larceny from Vehicle	7	2	250.0%	7	0.0%	17	14	21.4%	60	94	-36.2%	
Other Larceny	8	6	33.3%	11	-27.3%	36	28	28.6%	302	268	12.7%	
Total:	18	11	63.6%	20	-10.0%	64	50	28.0%	471	490	-3.9%	
OTHER CRIME:												
Simple Assault	1	5	-80.0%	0		8	15	-46.7%	93	142	-34.5%	
Prostitution	0	0		0		0	1	-100.0%	0	1	-100.0%	
Drugs & Narcotics	2	2	0.0%	0		5	6	-16.7%	90	94	-4.3%	
Vandalism	4	5	-20.0%	3	33.3%	16	12	33.3%	161	171	-5.8%	
Intimidation/Threatening	10	6	66.7%	8	25.0%	21	11	90.9%	123	119	3.4%	
Weapons Violation	0	2	-100.0%	0		0	7	-100.0%	21	27	-22.2%	
Total:	17	20	-15.0%	11	54.5%	50	52	-3.8%	488	554	-11.9%	
Motor Vehicle Stops	43	63	-31.7%	13	230.8%	126	306	-58.8%	785	1530	-48.7%	
Confirmed Shots Fired	0	0		0		0	0		9	10	-10.0%	

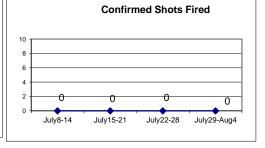


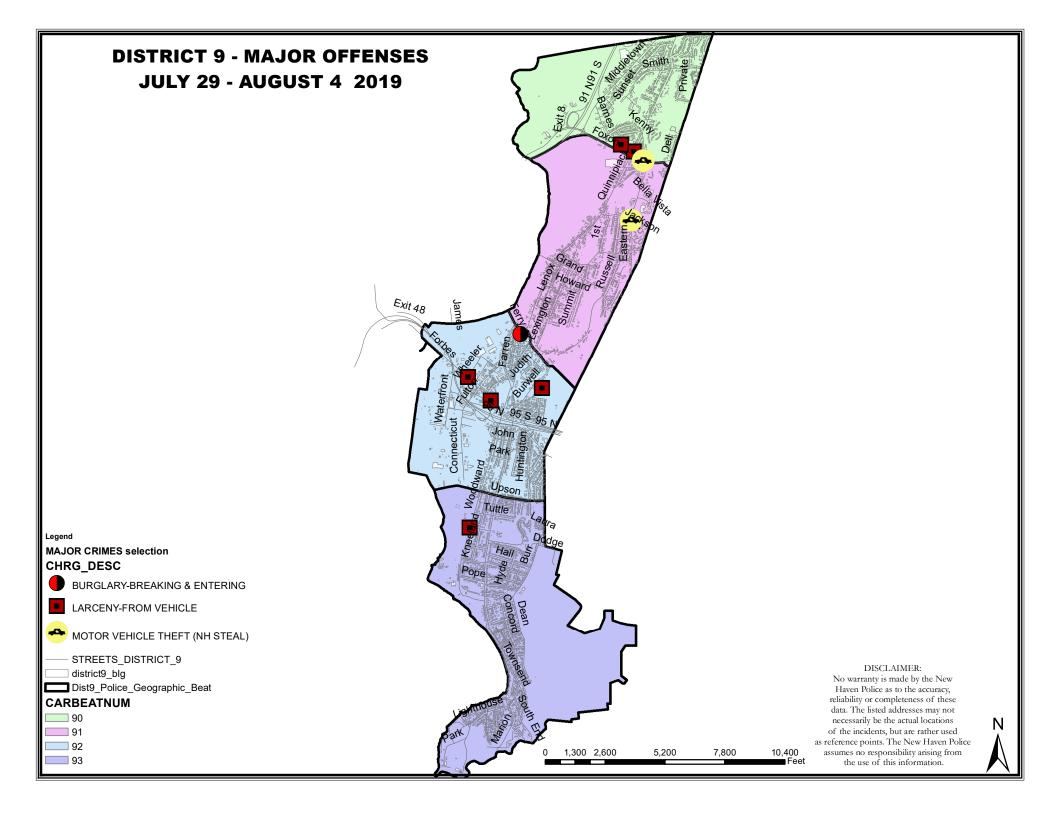












DISTRICT 9 - MAJOR OFFENSES BETWEEN JULY 29 AND AUGUST 4 2019

CASE#	CHRG_DESC	PREM_DESC	ADDRESS	DATE	TIME	DOW	DIST
19030128	BURGLARY-BREAKING & ENTERING	RESIDENCE/HOME	95 PARDEE ST	20190801	1220	THU	9
19029699	LARCENY-FROM VEHICLE	PARKING LOT / GARAGE	1279 QUINNIPIAC AVE	20190729	0835	MON	9
19029764	LARCENY-FROM VEHICLE	RESIDENCE/HOME	274 WOODWARD AVE	20190729	2135	MON	9
19029834	LARCENY-FROM VEHICLE	RESIDENCE/HOME	328 FORBES AVE	20190730	0823	TUE	9
19029872	LARCENY-FROM VEHICLE	PARKING LOT / GARAGE	311 EASTERN ST	20190730	1431	TUE	9
19029961	LARCENY-FROM VEHICLE	RESIDENCE/HOME	58 MILTON ST	20190731	0733	WED	9
19029966	LARCENY-FROM VEHICLE	PARKING LOT / GARAGE	192 FORBES AVE	20190731	0853	WED	9
19030027	LARCENY-FROM VEHICLE	PARKING LOT / GARAGE	201 BARNES AVE, FL01	20190803	1857	SAT	9
19029909	MOTOR VEHICLE THEFT (NH STEAL)	PARKING LOT / GARAGE	318 EASTERN ST	20190730	0952	TUE	9
19030507	MOTOR VEHICLE THEFT (NH STEAL)	PARKING LOT / GARAGE	400 FOXON BLVD	20190803	0337	SAT	9

Current Week 7/29/2019 8/4/2019 (Monday-Sunday) to **Prior Week** 7/22/2019 7/28/2019 (Prior Week) to Last 4 Weeks 7/8/2019 8/4/2019 (28 Day Period) to Year to Date (YTD) 8/4/2019 1/1/2019 to

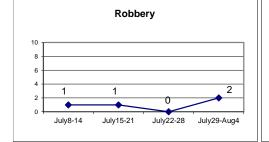


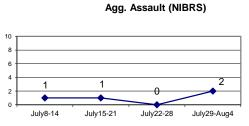
Each period is compared to the same period in the previous year.

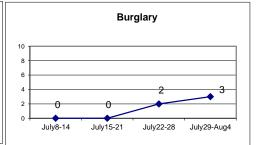
DISTRICT 10 - BEAVER HILL

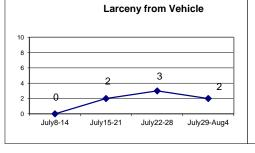
Incident Reports

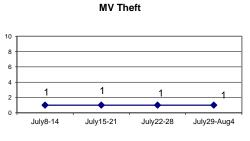
	Week to Date			Prior Week		28 days			Year to Date		
VIOLENT CRIME:	2019	2018	Cng	2019	Cng	2019	2018	Cng	2019	2018	Cng
Murder Victims	0	0		0		0	0		3	1	200.0%
Felony Sex. Assault	0	0		0		0	0		0	1	-100.0%
Robbery with Firearm	1	0		0		2	2	0.0%	4	9	-55.6%
Other Robbery	1	0		0		2	3	-33.3%	11	9	22.2%
Assault with Firearm Victims	1	1	0.0%	0		1	1	0.0%	6	6	0.0%
Agg. Assault (NIBRS)	2	0		0		4	5	-20.0%	32	28	14.3%
Total:	5	1	400.0%	0		9	11	-18.2%	56	54	3.7%
PROPERTY CRIME:											
Burglary	3	0		2	50.0%	5	2	150.0%	23	31	-25.8%
MV Theft	1	1	0.0%	1	0.0%	4	5	-20.0%	35	46	-23.9%
Larceny from Vehicle	2	5	-60.0%	3	-33.3%	7	17	-58.8%	43	61	-29.5%
Other Larceny	1	2	-50.0%	0		3	13	-76.9%	90	89	1.1%
Total:	7	8	-12.5%	6	16.7%	19	37	-48.6%	191	227	-15.9%
OTHER CRIME:											
Simple Assault	1	1	0.0%	0		2	16	-87.5%	54	97	-44.3%
Prostitution	0	0		0		0	0		0	0	
Drugs & Narcotics	3	2	50.0%	1	200.0%	6	6	0.0%	50	66	-24.2%
Vandalism	2	4	-50.0%	4	-50.0%	13	15	-13.3%	87	108	-19.4%
Intimidation/Threatening	6	1	500.0%	2	200.0%	15	6	150.0%	72	72	0.0%
Weapons Violation	0	0		1	-100.0%	1	5	-80.0%	20	35	-42.9%
Total:	12	8	50.0%	8	50.0%	37	48	-22.9%	283	378	-25.1%
Motor Vehicle Stops	20	48	-58.3%	58	-65.5%	127	210	-39.5%	769	1337	-42.5%
Confirmed Shots Fired	0	0		0		0	0		4	4	0.0%

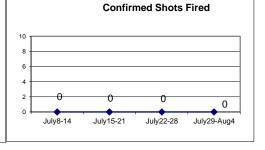


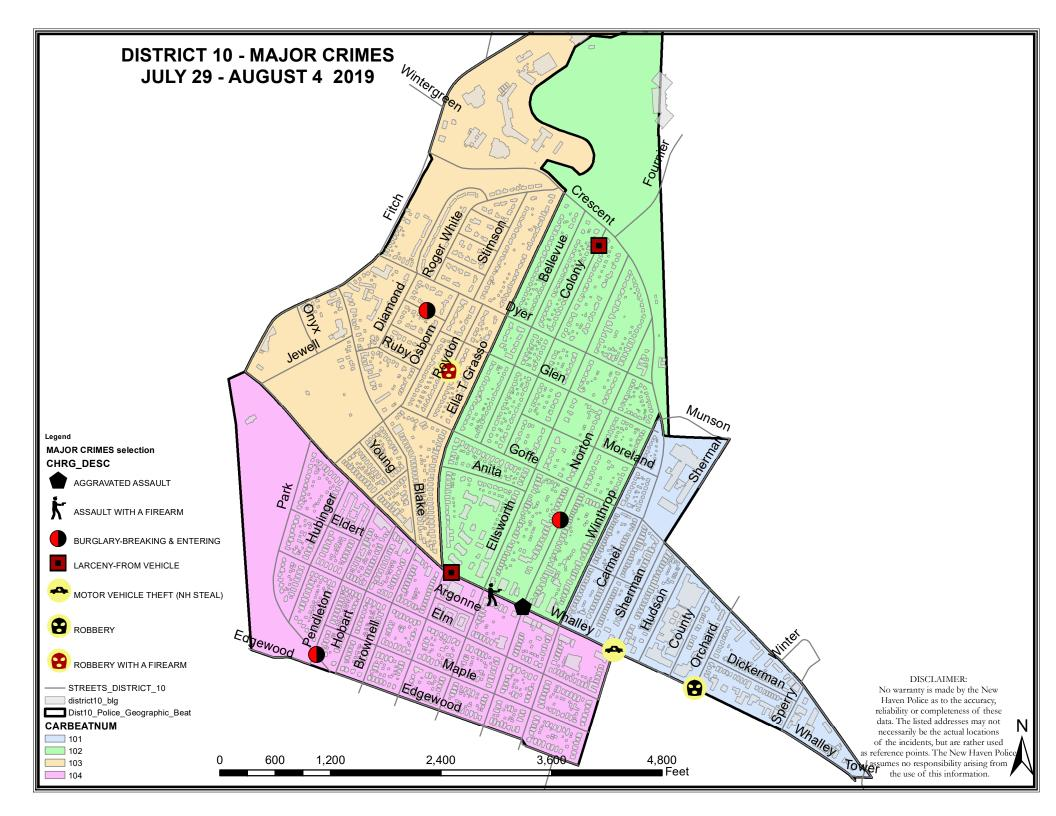












DISTRICT 10 - MAJOR OFFENSES BETWEEN JULY 29 AND AUGUST 4 2019

CASE#	CHRG_DESC	PREM_DESC	ADDRESS	DATE	TIME	DOW	DIST
19030417	AGGRAVATED ASSAULT	SPECIALITY STORE	383 WHALLEY AVE	20190802	1417	FRI	10
19029689	BURGLARY-BREAKING & ENTERING	RESIDENCE/HOME	340 NORTON ST, LEFT	20190729	0138	MON	10
19029937	BURGLARY-BREAKING & ENTERING	RESIDENCE/HOME	23 WELLINGTON RD	20190730	2154	TUE	10
19030025	BURGLARY-BREAKING & ENTERING	RESIDENCE/HOME	25 W PARK AVE	20190731	1618	WED	10
19030494	ASSAULT WITH A FIREARM	STREET/HIGHWAY/ALLEYWAY	418 WHALLEY AVE	20190803	0126	SAT	10
19029970	LARCENY-FROM VEHICLE	PARKING LOT / GARAGE	465 WHALLEY AVE, APTK	20190731	0925	WED	10
19030531	LARCENY-FROM VEHICLE	RESIDENCE/HOME	249 COLONY RD	20190803	1040	SAT	10
19030619	MOTOR VEHICLE THEFT (NH STEAL)	RESIDENCE/HOME	WHALLEY AVE & SHERMAN AVE	20190803	2211	SAT	10
19029972	ROBBERY	STREET/HIGHWAY/ALLEYWAY	WHALLEY AVE & ORCHARD ST	20190731	0844	WED	10
19030478	ROBBERY WITH A FIREARM	RESIDENCE/HOME	120 ROYDON RD	20190802	2221	FRI	10