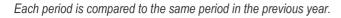
WEEKLY CRIME / CFS COMPARISON REPORT

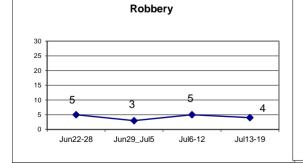
This report covers periods:

Current Week 7/13/2020 7/19/2020 (Monday-Sunday) to **Prior Week** 7/6/2020 to 7/12/2020 (Prior Week) Last 4 Weeks 6/22/2020 7/19/2020 (28 Day Period) to Year to Date (YTD) 7/19/2020 1/1/2020 to





	V	Veek to Date	e	Prior V	Veek		28 days		Y	ear to Date	
VIOLENT CRIME:	2020	2019	Cng	2020	Cng	2020	2019	Cng	2020	2019	Cng
Murder Victims	2	0		1	100.0%	4	1	300.0%	11	6	83.3%
Felony Sex. Assault	0	2	-100.0%	0		1	5	-80.0%	21	28	-25.0%
Robbery with Firearm	2	3	-33.3%	0		3	4	-25.0%	54	48	12.5%
Other Robbery	2	4	-50.0%	5	-60.0%	14	15	-6.7%	108	88	22.7%
Assault with Firearm Victims	5	0		8	-37.5%	22	5	340.0%	58	37	56.8%
Agg. Assault (NIBRS)	10	10	0.0%	13	-23.1%	45	60	-25.0%	203	382	-46.9%
Total:	21	19	10.5%	27	-22.2%	89	90	-1.1%	455	589	-22.8%
PROPERTY CRIME:											
Burglary	13	14	-7.1%	14	-7.1%	49	52	-5.8%	249	334	-25.4%
MV Theft	6	13	-53.8%	4	50.0%	35	56	-37.5%	354	343	3.2%
Larceny from Vehicle	6	20	-70.0%	7	-14.3%	36	92	-60.9%	371	475	-21.9%
Other Larceny	44	60	-26.7%	44	0.0%	172	200	-14.0%	1,327	1,400	-5.2%
Total:	69	107	-35.5%	69	0.0%	292	400	-27.0%	2,301	2,552	-9.8%
OTHER CRIME:											
Simple Assault	11	44	-75.0%	22	-50.0%	84	161	-47.8%	542	1,097	-50.6%
Prostitution	0	0		0		0	0		0	1	-100.0%
Drugs & Narcotics	8	25	-68.0%	4	100.0%	18	81	-77.8%	470	690	-31.9%
Vandalism	36	52	-30.8%	40	-10.0%	152	181	-16.0%	1,070	1,272	-15.9%
Intimidation/Threatening-no	35	21	66.7%	48	-27.1%	163	81	101.2%	1,006	661	52.2%
Weapons Violation	5	5	0.0%	12	-58.3%	26	36	-27.8%	229	284	-19.4%
Total:	95	147	-35.4%	126	-24.6%	443	540	-18.0%	3,317	4,005	-17.2%
Motor Vehicle Stops	19	288	-93.4%	12	58.3%	43	1002	-95.7%	5,292	6,599	-19.8%

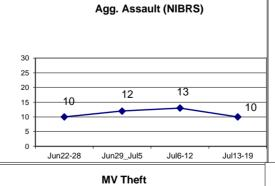


Confirmed Shots Fired

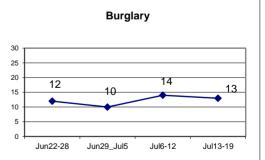
2

350.0%

7



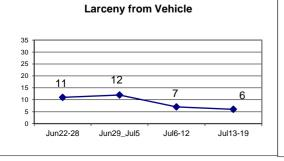
28.6%

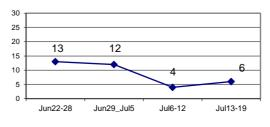


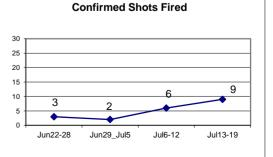
108

31.7%

90.9%

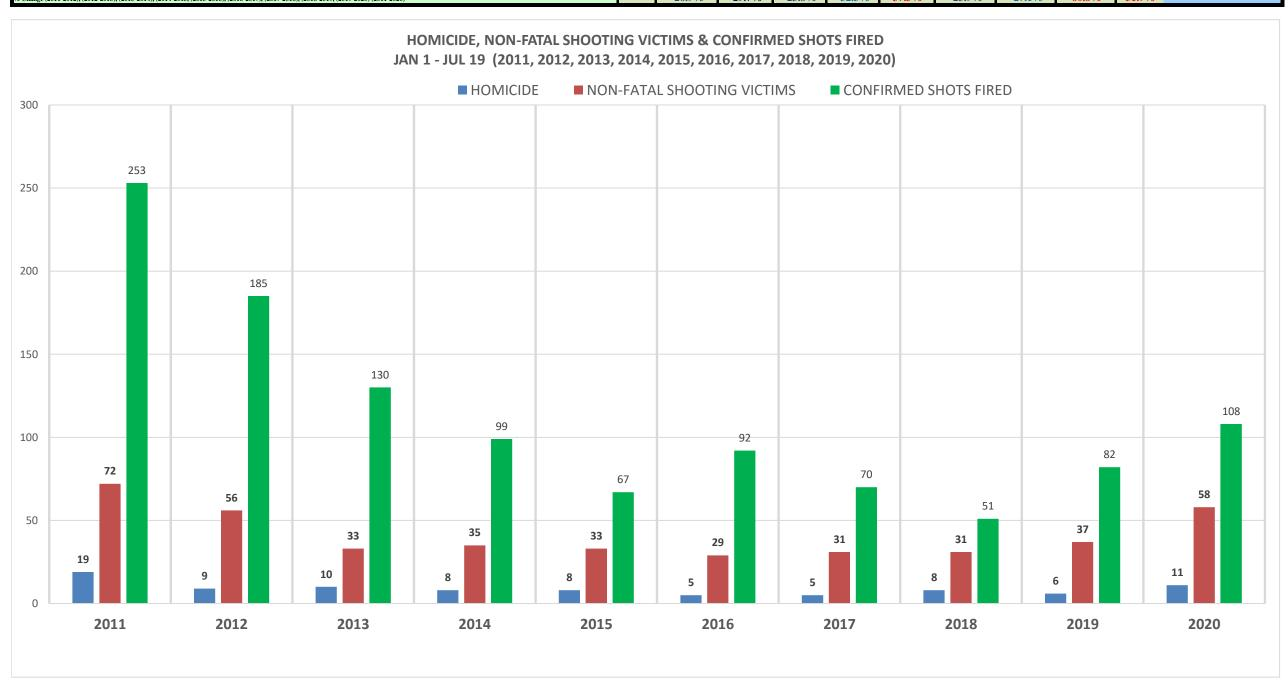






JAN 1 TO JUL 19 COMPARISON (2011, 2012, 2013, 2014, 2015, 2016, 2017, 2018, 2019 & 2020)

											% CHANGE
	2011	2012	2013	2014	2015	2016	2017	2018	2019	2020	2011 & 2020
HOMICIDE	19	9	10	8	8	5	5	8	6	11	-42.1%
% Change (2011-2012), (2012-2013), (2013-2014), (2014-2015, (2015-2016), (2016-2017), (2017-2018), (2018-2019, (2019-2020) (2011-2020)		-52.6%	11.1%	-20.0%	0.0%	-37.5%	0.0%	60.0%	-25.0%	83.3%	
NON-FATAL SHOOTING VICTIMS	72	56	33	35	33	29	31	31	37	58	-19.4%
% Change (2011-2012), (2012-2013), (2013-2014), (2014-2015, (2015-2016), (2016-2017), (2017-2018), (2018-2019, (2019-2020) (2011-2020)		-22.2%	-41.1%	6.1%	-5.7%	-12.1%	6.9%	0.0%	19.4%	56.8%	
CONFIRMED SHOTS FIRED	253	185	130	99	67	92	70	51	82	108	-57.3%
% Change (2011-2012), (2012-2013), (2013-2014), (2014-2015, (2015-2016), (2016-2017), (2017-2018), (2018-2019, (2019-2020) (2011-2020)		-26.9%	-29.7%	-23.8%	-32.3%	37.3%	-23.9%	-27.1%	60.8%	31.7%	



Current Week 7/13/2020 7/19/2020 (Monday-Sunday) to **Prior Week** 7/6/2020 7/12/2020 (Prior Week) to Last 4 Weeks 6/22/2020 7/19/2020 (28 Day Period) to Year to Date (YTD) 1/1/2020 7/19/2020 to

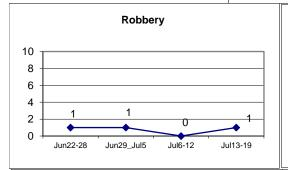


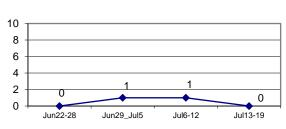
Each period is compared to the same period in the previous year.

DISTRICT 1 - DOWNTOWN

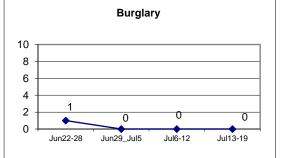
Incident Reports

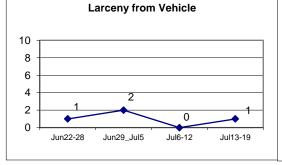
,				incident Reports									
		Week to Dat	е	Prior	Week		28 days)	ear to Dat	е		
VIOLENT CRIME:	2020	2019	Cng	2020	Cng	2020	2019	Cng	2020	2019	Cng		
Murder Victims	0	0		0		0	0		0	0			
Felony Sex. Assault	0	0		0		0	0		2	2	0.0%		
Robbery with Firearm	0	0		0		0	0		5	2	150.0%		
Other Robbery	1	1	0.0%	0		3	1	200.0%	15	7	114.3%		
Assault with Firearm Victims	0	0		0		0	0		0	0			
Agg. Assault (NIBRS)	0	0		1	-100.0%	2	0		10	19	-47.4%		
Total:	1	1	0.0%	1	0.0%	5	1	400.0%	32	30	6.7%		
PROPERTY CRIME:													
Burglary	0	1	-100.0%	0		1	3	-66.7%	26	24	8.3%		
MV Theft	0	1	-100.0%	0		5	4	25.0%	24	22	9.1%		
Larceny from Vehicle	1	1	0.0%	0		4	8	-50.0%	35	68	-48.5%		
Other Larceny	4	7	-42.9%	4	0.0%	12	21	-42.9%	122	158	-22.8%		
Total:	5	10	-50.0%	4	25.0%	22	36	-38.9%	207	272	-23.9%		
OTHER CRIME:													
Simple Assault	0	4	-100.0%	4	-100.0%	10	10	0.0%	48	94	-48.9%		
Prostitution	0	0		0		0	0		0	0			
Drugs & Narcotics	0	3	-100.0%	0		0	6	-100.0%	12	44	-72.7%		
Vandalism	1	2	-50.0%	0		9	8	12.5%	98	107	-8.4%		
Intimidation/Threatening	1	3	-66.7%	0		2	10	-80.0%	34	50	-32.0%		
Weapons Violation	0	0		0		1	0		7	6	16.7%		
Total:	2	12	-83.3%	4	-50.0%	22	34	-35.3%	199	301	-33.9%		
Motor Vehicle Stops	1	78	-98.7%	0		4	199	-98.0%	1135	1156	-1.8%		
Confirmed Shots Fired	0	0		0		0	0		0	1	-100.0%		

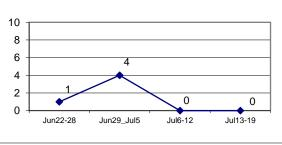




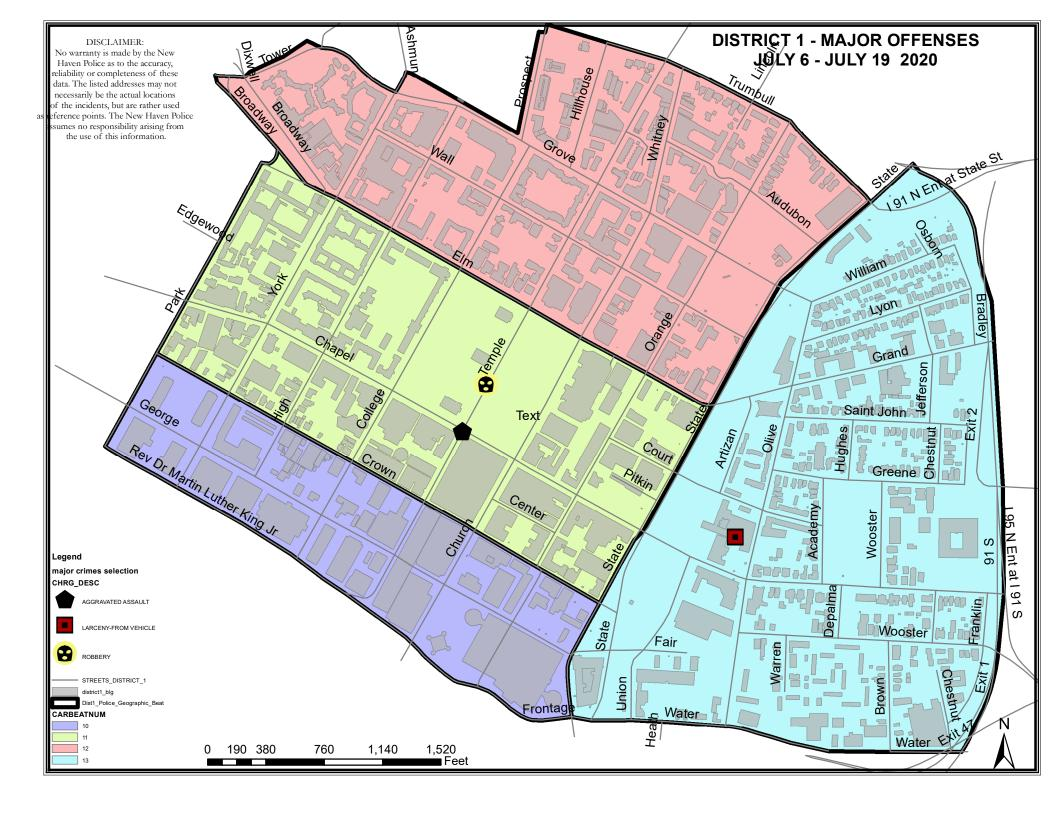
Agg. Assault (NIBRS)











		DISTRICT 1 - MAJOR CRIMES BET	TWEEN JULY 6 AND JULY 19 2020)			
CASE#	CHRG_DESC	PREM_DESC	ADDRESS	DATE	TIME	DOW	DIST
20023774	AGGRAVATED ASSAULT	AIR/BUS/TRAIN TERMINAL	CHAPEL ST & TEMPLE ST	20200709	1703	THU	1
20024252	LARCENY-FROM VEHICLE	STREET/HIGHWAY/ALLEYWAY	78 OLIVE ST	20200714	1110	TUE	1
20024209	ROBBERY	STREET/HIGHWAY/ALLEYWAY	230 TEMPLE ST	20200713	2153	MON	1

Current Week 7/13/2020 7/19/2020 (Monday-Sunday) to **Prior Week** (Prior Week) 7/6/2020 7/12/2020 to Last 4 Weeks 6/22/2020 7/19/2020 (28 Day Period) to Year to Date (YTD) 1/1/2020 to 7/19/2020

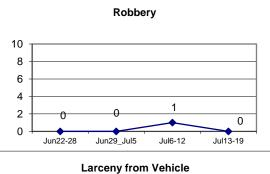


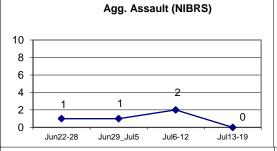
Each period is compared to the same period in the previous year.

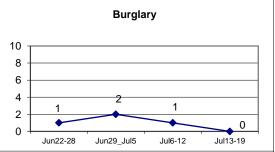
DISTRICT 2 - WESTVILLE

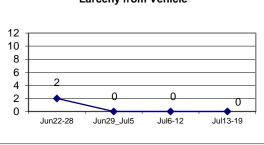
	ci					

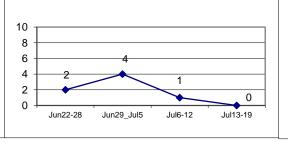
	Incident Reports										
	W	eek to Date		Prior	Week		28 days		Υe	ear to Date)
VIOLENT CRIME:	2020	2019	Cng	2020	Cng	2020	2019	Cng	2020	2019	Cng
Murder Victims	0	0		0		0	0		1	0	
Felony Sex. Assault	0	0		0		1	0		4	4	0.0%
Robbery with Firearm	0	0		0		0	0		4	4	0.0%
Other Robbery	0	0		1	-100.0%	1	1	0.0%	7	4	75.0%
Assault with Firearm Victims	0	0		1	-100.0%	3	0		6	2	200.0%
Agg. Assault (NIBRS)	0	0		2	-100.0%	4	3	33.3%	21	28	-25.0%
Total:	0	0		4	-100.0%	9	4	125.0%	43	42	2.4%
PROPERTY CRIME:											
Burglary	0	0		1	-100.0%	4	7	-42.9%	26	54	-51.9%
MV Theft	0	2	-100.0%	1	-100.0%	7	5	40.0%	46	36	27.8%
Larceny from Vehicle	0	4	-100.0%	0		2	14	-85.7%	44	63	-30.2%
Other Larceny	5	6	-16.7%	4	25.0%	16	15	6.7%	170	151	12.6%
Total:	5	12	-58.3%	6	-16.7%	29	41	-29.3%	286	304	-5.9%
OTHER CRIME:											
Simple Assault	1	5	-80.0%	3	-66.7%	7	19	-63.2%	44	101	-56.4%
Prostitution	0	0		0		0	0		0	1	-100.0%
Drugs & Narcotics	1	0		1	0.0%	4	3	33.3%	36	32	12.5%
Vandalism	4	11	-63.6%	6	-33.3%	23	24	-4.2%	115	169	-32.0%
Intimidation/Threatening	4	2	100.0%	6	-33.3%	21	9	133.3%	94	74	27.0%
Weapons Violation	0	0		1	-100.0%	3	4	-25.0%	23	25	-8.0%
Total:	10	18	-44.4%	17	-41.2%	58	59	-1.7%	312	402	-22.4%
Motor Vehicle Stops	2	2	0.0%	0		3	33	-90.9%	230	257	-10.5%
Confirmed Shots Fired	0	0		0		0	2	-100.0%	9	10	-10.0%

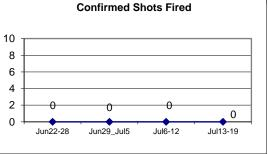


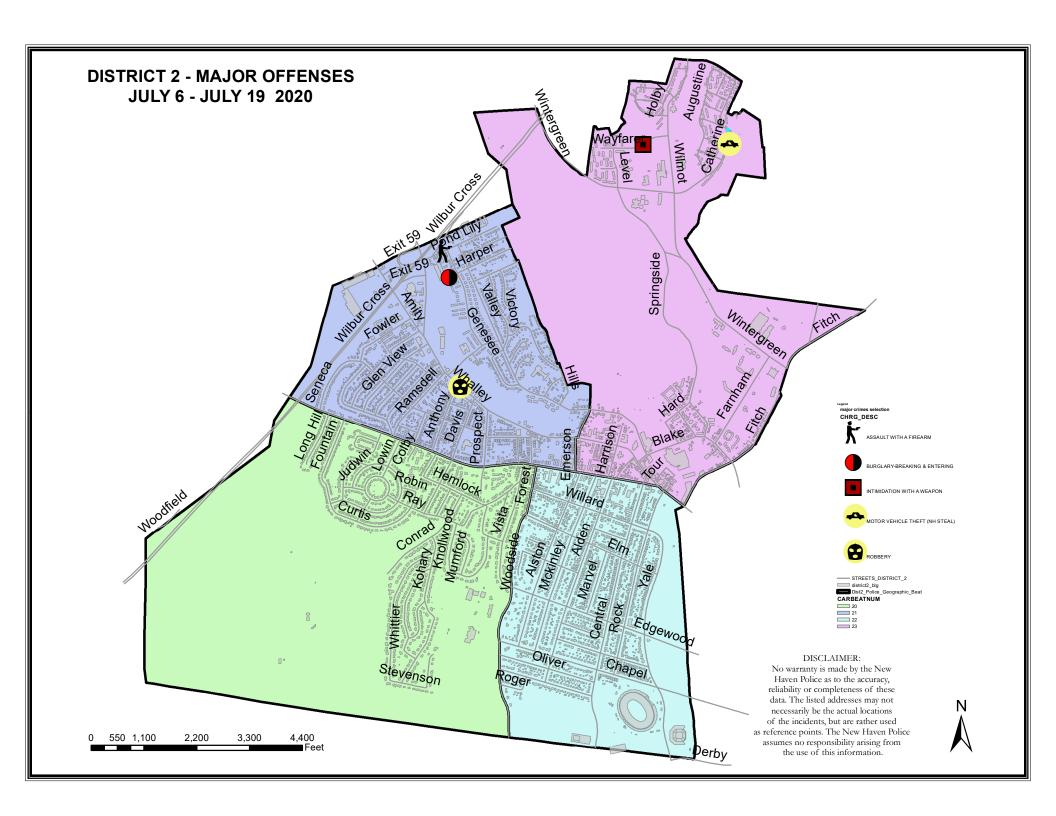












		DISTRICT 2 - MAJOR CRIMES BE	STRICT 2 - MAJOR CRIMES BETWEEN JULY 6 AND JULY 19 2020							
CASE#	CHRG_DESC	PREM_DESC	ADDRESS	DATE	TIME	DOW	DIST			
20024029	ASSAULT WITH A FIREARM	HOTEL/MOTEL/ETC	45 POND LILY AVE, RM149	20200712	0152	SUN	2			
20023686	BURGLARY-BREAKING & ENTERING	RESIDENCE/HOME	49 HARPER AVE	20200709	0824	THU	2			
20023449	INTIMIDATION WITH A WEAPON	RESIDENCE/HOME	99 WAYFARER ST	20200706	1908	MON	2			
20023399	MOTOR VEHICLE THEFT (NH STEAL)	STREET/HIGHWAY/ALLEYWAY	14 CATHERINE WAY	20200706	0545	MON	2			
20023559	ROBBERY	STREET/HIGHWAY/ALLEYWAY	1336 WHALLEY AVE	20200707	2335	TUE	2			

Current Week (Monday-Sunday) 7/13/2020 to 7/19/2020 **Prior Week** 7/6/2020 7/12/2020 (Prior Week) to Last 4 Weeks 6/22/2020 to 7/19/2020 (28 Day Period) Year to Date (YTD) 1/1/2020 7/19/2020 to

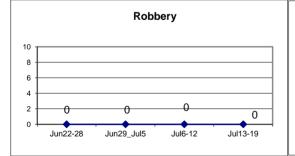


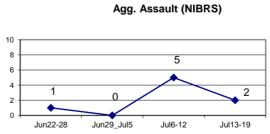
Each period is compared to the same period in the previous year.

DISTRICT 3 - HILL SOUTH

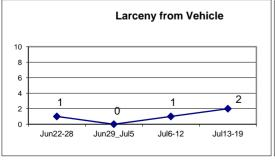
ident	

		Week to Da	ite	Prior	Week	28 days			Year to Date		
VIOLENT CRIME:	2020	2019	Cng	2020	Cng	2020	2019	Cng	2020	2019	Cng
Murder Victims	0	0		1	-100.0%	2	0		3	1	200.0%
Felony Sex. Assault	0	1	-100.0%	0		0	1	-100.0%	3	5	-40.0%
Robbery with Firearm	0	0		0		0	1	-100.0%	1	13	-92.3%
Other Robbery	0	0		0		0	1	-100.0%	6	9	-33.3%
Assault with Firearm Victims	0	0		2	-100.0%	3	1	200.0%	7	2	250.0%
Agg. Assault (NIBRS)	2	2	0.0%	5	-60.0%	8	11	-27.3%	25	43	-41.9%
Total:	2	3	-33.3%	8	-75.0%	13	15	-13.3%	45	73	-38.4%
PROPERTY CRIME:											
Burglary	3	2	50.0%	2	50.0%	6	3	100.0%	23	34	-32.4%
MV Theft	1	0		0		5	4	25.0%	33	29	13.8%
Larceny from Vehicle	2	1	100.0%	1	100.0%	4	7	-42.9%	35	33	6.1%
Other Larceny	2	7	-71.4%	3	-33.3%	10	24	-58.3%	83	96	-13.5%
Total:	8	10	-20.0%	6	33.3%	25	38	-34.2%	174	192	-9.4%
OTHER CRIME:											
Simple Assault	1	7	-85.7%	3	-66.7%	4	17	-76.5%	40	129	-69.0%
Prostitution	0	0		0		0	0		0	0	
Drugs & Narcotics	0	5	-100.0%	0		0	9	-100.0%	101	93	8.6%
Vandalism	3	2	50.0%	4	-25.0%	15	14	7.1%	117	119	-1.7%
Intimidation/Threatening	3	0		7	-57.1%	20	8	150.0%	108	82	31.7%
Weapons Violation	1	0		4	-75.0%	5	7	-28.6%	35	42	-16.7%
Total:	8	14	-42.9%	18	-55.6%	44	55	-20.0%	401	465	-13.8%
Motor Vehicle Stops	4	19	-78.9%	1	300.0%	5	112	-95.5%	639	641	-0.3%
Confirmed Shots Fired	2	1	100.0%	3	-33.3%	5	2	150.0%	20	16	25.0%



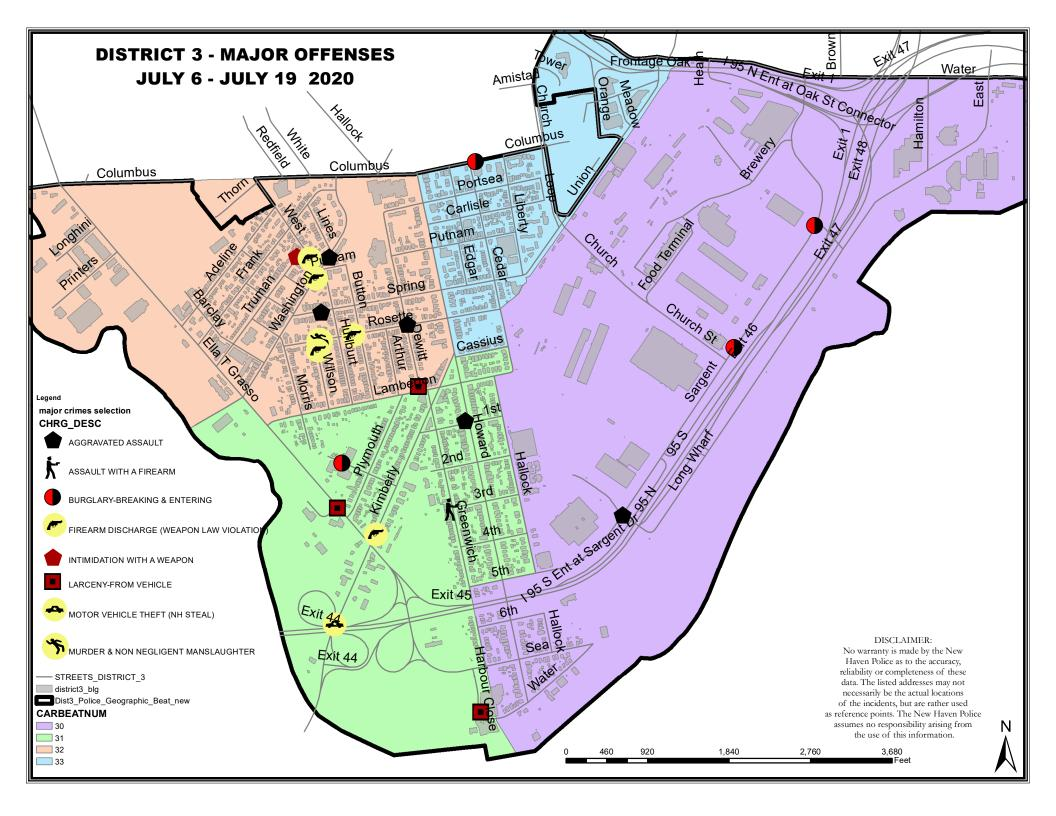












		DISTRICT 3 - MAJOR CRIMES BI	ETWEEN JULY 6 AND JULY 19 2	2020			
CASE#	CHRG_DESC	PREM_DESC	ADDRESS	DATE	TIME	DOW	DIST
20023471	AGGRAVATED ASSAULT	RESIDENCE/HOME	91 ROSETTE ST, 301	20200707	0351	TUE	3
20023476	AGGRAVATED ASSAULT	RESIDENCE/HOME	332 HOWARD AVE, FL01	20200707	0614	TUE	3
20023941	AGGRAVATED ASSAULT	RESIDENCE/HOME	548 WASHINGTON AVE	20200711	0613	SAT	3
20024028	AGGRAVATED ASSAULT	STREET/HIGHWAY/ALLEYWAY	LONG WHARF DR & SARGENT	20200712	0134	SUN	3
20024327	AGGRAVATED ASSAULT	RESIDENCE/HOME	218 SPRING ST, FL02	20200714	2309	TUE	3
20024121	ASSAULT WITH A FIREARM	STREET/HIGHWAY/ALLEYWAY	314 GREENWICH AVE	20200712	2355	SUN	3
20023847	BURGLARY-BREAKING & ENTERING	GOVERNMENT/PUBLIC BUILDING	62 GRANT ST	20200710	1339	FRI	3
20023912	BURGLARY-BREAKING & ENTERING	GOVERNMENT/PUBLIC BUILDING	62 GRANT ST	20200711	1229	SAT	3
20024132	BURGLARY-BREAKING & ENTERING	CONSTRUCTION SITE	500 SARGENT DR	20200713	0623	MON	3
20024131	BURGLARY-BREAKING & ENTERING	DRUG STORE/DR`S OFFICE/HOSPI	150 SARGENT DR	20200713	0749	MON	3
20024145	BURGLARY-BREAKING & ENTERING	SCHOOL-PRESCHOOL THRU 12TH	208 COLUMBUS AVE	20200713	0833	MON	3
20024347	FIREARM DISCHARGE (WEAPON LAW VIOLATIO	STREET/HIGHWAY/ALLEYWAY	150 ROSETTE ST	20200715	0550	WED	3
20023557	FIREARM DISCHARGE (WEAPON LAW VIOLATIO	RESIDENCE/HOME	216 KIMBERLY AVE, FL03	20200707	2248	TUE	3
20024779	FIREARM DISCHARGE (WEAPON LAW VIOLATIO	STREET/HIGHWAY/ALLEYWAY	18 WEST ST	20200719	2344	SUN	3
20023995	FIREARM DISCHARGE (WEAPON LAW VIOLATIO	STREET/HIGHWAY/ALLEYWAY	614 WASHINGTON AVE	20200711	1857	SAT	3
20024026	FIREARM DISCHARGE (WEAPON LAW VIOLATIO	STREET/HIGHWAY/ALLEYWAY	61 WILSON ST	20200712	0143	SUN	3
20024435	INTIMIDATION WITH A WEAPON	RESIDENCE/HOME	11 TRUMAN ST, FL02	20200716	1109	THU	3
20023416	LARCENY-FROM VEHICLE	PARKING LOT / GARAGE	65 HARBOUR CLOSE	20200706	1330	MON	3
20024253	LARCENY-FROM VEHICLE	PARKING LOT / GARAGE	6 DEWITT ST	20200714	1122	TUE	3
20024632	LARCENY-FROM VEHICLE	PARKING LOT / GARAGE	220 ELLA T GRASSO BLVD	20200718	1008	SAT	3
20024325	MOTOR VEHICLE THEFT (NH STEAL)	SERVICE/GAS STATION	241 KIMBERLY AVE	20200714	2317	TUE	3

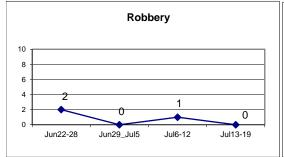
Current Week 7/13/2020 7/19/2020 (Monday-Sunday) to 7/12/2020 **Prior Week** 7/6/2020 (Prior Week) to Last 4 Weeks (28 Day Period) 6/22/2020 to 7/19/2020 Year to Date (YTD) 1/1/2020 7/19/2020 to

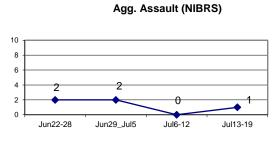


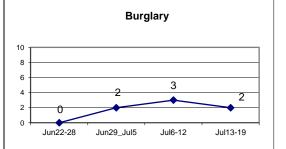
Each period is compared to the same period in the previous year.

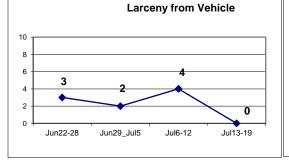
DISTRICT 4 - DWIGHT

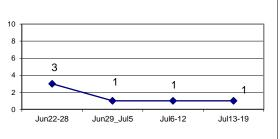
	V	Veek to Date	e	Prior	Week		28 days		,	Year to Da	te
VIOLENT CRIME:	2020	2019	Cng	2020	Cng	2020	2019	Cng	2020	2019	Cng
Murder Victims	0	0		0		0	0		0	0	
Felony Sex. Assault	0	0		0		0	1	-100.0%	4	2	100.0%
Robbery with Firearm	0	0		0		0	0		11	2	450.0%
Other Robbery	0	1	-100.0%	1	-100.0%	3	1	200.0%	10	14	-28.6%
Assault with Firearm Victims	0	0		0		3	0		6	4	50.0%
Agg. Assault (NIBRS)	1	1	0.0%	0		5	8	-37.5%	23	44	-47.7%
Total:	1	2	-50.0%	1	0.0%	11	10	10.0%	54	66	-18.2%
PROPERTY CRIME:											
Burglary	2	2	0.0%	3	-33.3%	7	2	250.0%	23	35	-34.3%
MV Theft	1	0		1	0.0%	6	6	0.0%	43	35	22.9%
Larceny from Vehicle	0	0		4	-100.0%	9	7	28.6%	49	50	-2.0%
Other Larceny	5	8	-37.5%	5	0.0%	19	31	-38.7%	168	221	-24.0%
Total:	8	10	-20.0%	13	-38.5%	41	46	-10.9%	283	341	-17.0%
OTHER CRIME:											
Simple Assault	2	6	-66.7%	3	-33.3%	9	17	-47.1%	76	112	-32.1%
Prostitution	0	0		0		0	0		0	0	
Drugs & Narcotics	1	4	-75.0%	0		1	11	-90.9%	54	85	-36.5%
Vandalism	8	5	60.0%	1	700.0%	16	22	-27.3%	122	134	-9.0%
Intimidation/Threatening	5	3	66.7%	5	0.0%	17	9	88.9%	124	66	87.9%
Weapons Violation	1	0		2	-50.0%	5	2	150.0%	30	23	30.4%
Total:	17	18	-5.6%	11	54.5%	48	61	-21.3%	406	420	-3.3%
Motor Vehicle Stops	0	7	-100.0%	3	-100.0%	4	64	-93.8%	425	521	-18.4%
Confirmed Shots Fired	0	0		1	-100.0%	2	2	0.0%	12	6	100.0%



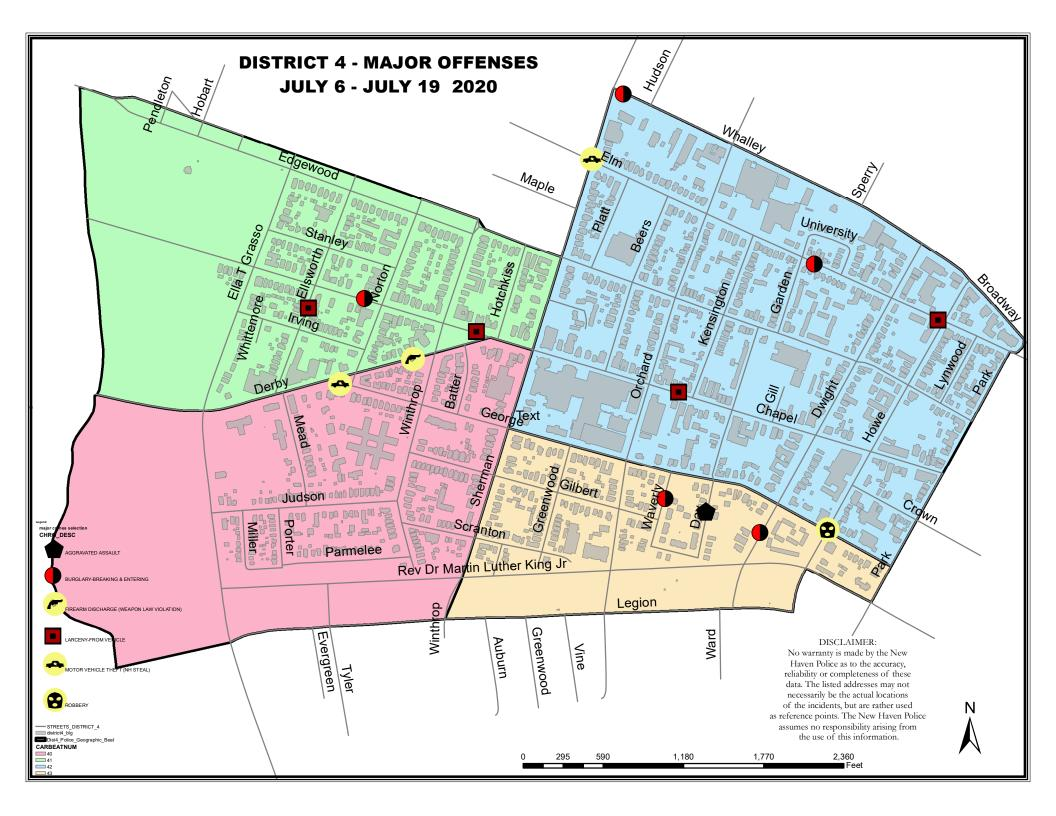












		DISTRICT 4 - MAJOR CRIMES BE	TWEEN JULY 6 AND JULY 19 2020	0			
CASE#	CHRG_DESC	PREM_DESC	ADDRESS	DATE	TIME	DOW	DIST
20024226	AGGRAVATED ASSAULT	STREET/HIGHWAY/ALLEYWAY	72 DAY ST	20200714	0052	TUE	4
20023417	BURGLARY-BREAKING & ENTER	RESIDENCE/HOME	47 WAVERLY ST	20200706	1148	MON	4
20023526	BURGLARY-BREAKING & ENTER	RESIDENCE/HOME	1579 CHAPEL ST, APT104	20200707	1650	TUE	4
20023588	BURGLARY-BREAKING & ENTER	SERVICE/GAS STATION	286 WHALLEY AVE	20200708	1021	WED	4
20024504	BURGLARY-BREAKING & ENTER	RESIDENCE/HOME	480 ELM ST, FL02REAR	20200716	2344	THU	4
20024158	BURGLARY-BREAKING & ENTER	COMMERCIAL/OFFICE BLDG	56 DWIGHT ST	20200713	1103	MON	4
20023492	FIREARM DISCHARGE (WEAPON	STREET/HIGHWAY/ALLEYWAY	52 DERBY AVE	20200707	1045	TUE	4
20023500	LARCENY-FROM VEHICLE	STREET/HIGHWAY/ALLEYWAY	65 ELLSWORTH AVE	20200707	1412	TUE	4
20023659	LARCENY-FROM VEHICLE	PARKING LOT / GARAGE	1507 CHAPEL ST	20200708	2050	WED	4
20023810	LARCENY-FROM VEHICLE	STREET/HIGHWAY/ALLEYWAY	1367 CHAPEL ST, FL02	20200709	2218	THU	4
20023971	LARCENY-FROM VEHICLE	PARKING LOT / GARAGE	402 ELM ST	20200711	1121	SAT	4
20023635	MOTOR VEHICLE THEFT (NH STE	STREET/HIGHWAY/ALLEYWAY	ELM ST & SHERMAN AVE	20200708	1720	WED	4
20024433	MOTOR VEHICLE THEFT (NH STE	STREET/HIGHWAY/ALLEYWAY	800 GEORGE ST	20200716	1136	THU	4
20023420	ROBBERY	STREET/HIGHWAY/ALLEYWAY	GEORGE ST & HOWE ST	20200706	1326	MON	4

Current Week 7/13/2020 7/19/2020 (Monday-Sunday) to **Prior Week** 7/6/2020 to 7/12/2020 (Prior Week) Last 4 Weeks 6/22/2020 7/19/2020 (28 Day Period) to Year to Date (YTD) 1/1/2020 to 7/19/2020

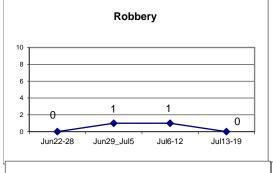


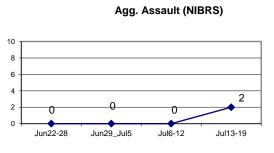
Each period is compared to the same period in the previous year.

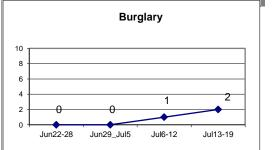
DISTRICT 5 - HILL NORTH

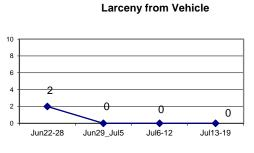
 nci	a.	n	6 D			~4~
 ш	u	71 II	ιn	νcr	w	ιι

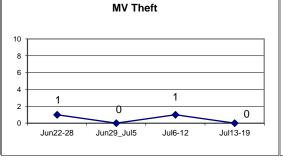
	V	Veek to Date	е	Prior Week 28 days				Year to Da	te		
VIOLENT CRIME:	2020	2019	Cng	2020	Cng	2020	2019	Cng	2020	2019	Cng
Murder Victims	0	0		0		0	0		1	1	0.0%
Felony Sex. Assault	0	0		0		0	0		1	4	-75.0%
Robbery with Firearm	0	1	-100.0%	0		0	1	-100.0%	3	4	-25.0%
Other Robbery	0	0		1	-100.0%	2	2	0.0%	10	6	66.7%
Assault with Firearm Victims	0	0		0		0	1	-100.0%	4	3	33.3%
Agg. Assault (NIBRS)	2	1	100.0%	0		2	5	-60.0%	14	32	-56.3%
Total:	2	2	0.0%	1	100.0%	4	9	-55.6%	33	50	-34.0%
PROPERTY CRIME:											
Burglary	2	2	0.0%	1	100.0%	3	5	-40.0%	14	14	0.0%
MV Theft	0	0		1	-100.0%	2	1	100.0%	27	21	28.6%
Larceny from Vehicle	0	1	-100.0%	0		2	3	-33.3%	19	29	-34.5%
Other Larceny	1	1	0.0%	1	0.0%	4	9	-55.6%	53	60	-11.7%
Total:	3	4	-25.0%	3	0.0%	11	18	-38.9%	113	124	-8.9%
OTHER CRIME:											
Simple Assault	1	1	0.0%	1	0.0%	6	11	-45.5%	55	103	-46.6%
Prostitution	0	0		0		0	0		0	0	
Drugs & Narcotics	1	2	-50.0%	0		3	11	-72.7%	55	67	-17.9%
Vandalism	4	4	0.0%	1	300.0%	11	12	-8.3%	67	73	-8.2%
Intimidation/Threatening	1	2	-50.0%	4	-75.0%	14	9	55.6%	78	54	44.4%
Weapons Violation	0	1	-100.0%	0		3	4	-25.0%	18	23	-21.7%
Total:	7	10	-30.0%	6	16.7%	37	47	-21.3%	273	320	-14.7%
Motor Vehicle Stops	2	35	-94.3%	1	100.0%	4	109	-96.3%	833	678	22.9%
Confirmed Shots Fired	2	0		0		4	0		9	4	125.0%

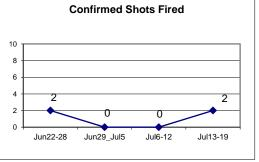


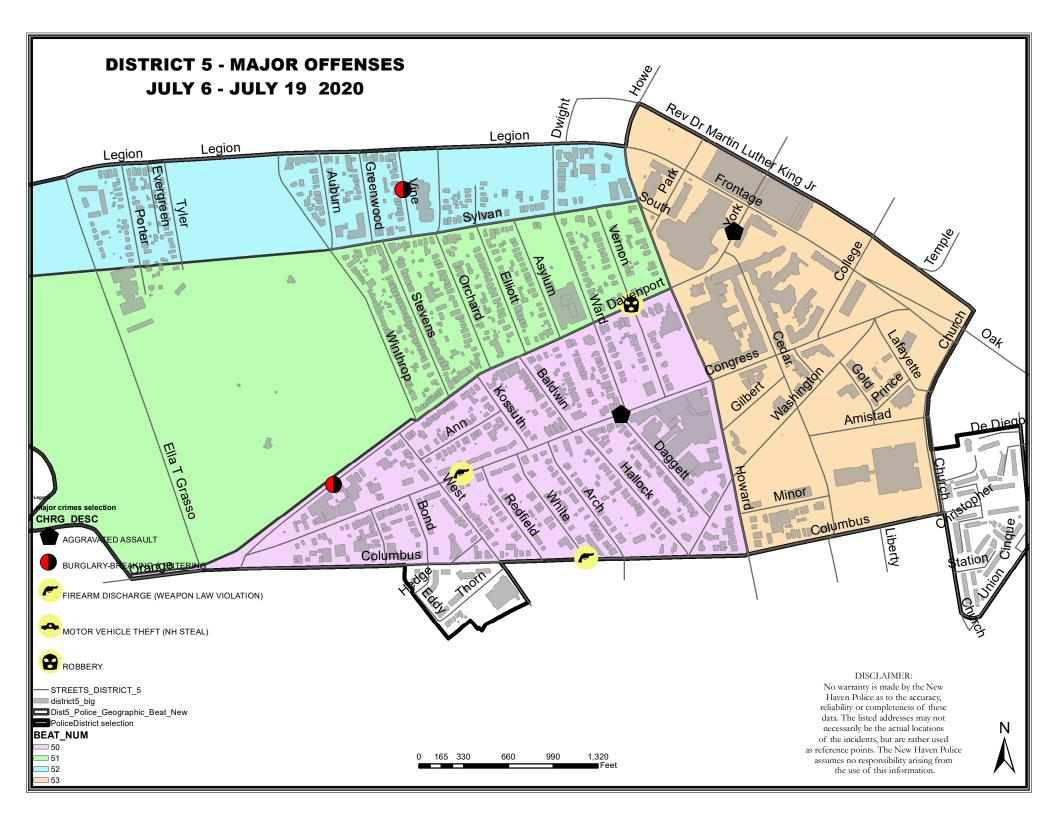












		DISTRICT 5 - MAJOR CRIMES BETV	WEEN JULY 6 AND JULY 19 2020				
CASE#	CHRG_DESC	PREM_DESC	ADDRESS	DATE	TIME	DOW	DIST
20024230	AGGRAVATED ASSAULT	STREET/HIGHWAY/ALLEYWAY	20 YORK ST	20200714	0306	TUE	5
20024530	AGGRAVATED ASSAULT	STREET/HIGHWAY/ALLEYWAY	DAGGETT ST & CONGRESS AVE	20200717	1152	FRI	5
20023861	BURGLARY-BREAKING & ENTERING	COMMERCIAL/OFFICE BLDG	354 DAVENPORT AVE	20200710	1500	FRI	5
20024424	BURGLARY-BREAKING & ENTERING	RESIDENCE/HOME	24 VINE ST	20200714	1007	TUE	5
20024244	BURGLARY-BREAKING & ENTERING	RESIDENCE/HOME	24 VINE ST, FL01	20200714	1007	TUE	5
20024604	FIREARM DISCHARGE (WEAPON LAW V	STREET/HIGHWAY/ALLEYWAY	767 CONGRESS AVE	20200718	0022	SAT	5
20024775	FIREARM DISCHARGE (WEAPON LAW V	STREET/HIGHWAY/ALLEYWAY	393 COLUMBUS AVE	20200719	2257	SUN	5
20023877	MOTOR VEHICLE THEFT (NH STEAL)	STREET/HIGHWAY/ALLEYWAY	COLUMBUS AVE	20200710	1658	FRI	5
20023918	ROBBERY	CONVENIENCE STORE	DAVENPORT AVE & VERNON ST	20200710	2358	FRI	5

Current Week 7/13/2020 7/19/2020 (Monday-Sunday) to **Prior Week** 7/6/2020 7/12/2020 (Prior Week) to Last 4 Weeks 6/22/2020 7/19/2020 (28 Day Period) to Year to Date (YTD) 7/19/2020 1/1/2020 to

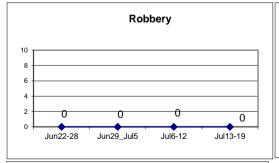


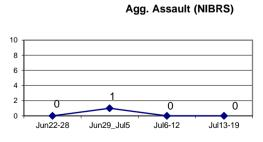
Each period is compared to the same period in the previous year.

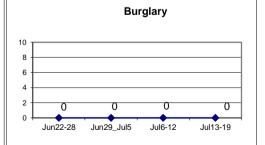
DISTRICT 6 - DIXWELL

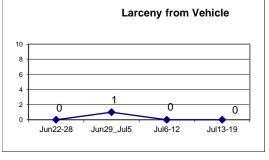
Incident Reports

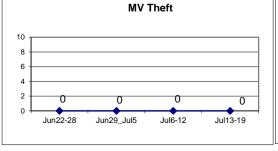
	W	eek to Da	ate	Prior	Week	ioident ive	28 days			Year to Da	ite
VIOLENT CRIME:	2020	2019	Cng	2020	Cng	2020	2019	Cng	2020	2019	Cng
Murder Victims	1	0		0		1	0		1	0	
Felony Sex. Assault	0	0		0		0	0		1	1	0.0%
Robbery with Firearm	0	0		0		0	0		2	1	100.0%
Other Robbery	0	0		0		0	0		7	1	600.0%
Assault with Firearm Victims	0	0		0		1	0		1	1	0.0%
Agg. Assault (NIBRS)	0	0		0		1	1	0.0%	5	9	-44.4%
Total:	1	0		0		3	1	200.0%	17	13	30.8%
PROPERTY CRIME:											
Burglary	0	1	-100.0%	0		0	1	-100.0%	0	6	-100.0%
MV Theft	0	0		0		0	0		6	10	-40.0%
Larceny from Vehicle	0	0		0		1	1	0.0%	7	6	16.7%
Other Larceny	0	0		1	-100.0%	2	2	0.0%	30	30	0.0%
Total:	0	1	-100.0%	1	-100.0%	3	4	-25.0%	43	52	-17.3%
OTHER CRIME:											
Simple Assault	0	0		1	-100.0%	2	5	-60.0%	11	38	-71.1%
Prostitution	0	0		0		0	0		0	0	
Drugs & Narcotics	1	0		0		1	2	-50.0%	8	21	-61.9%
Vandalism	2	0		2	0.0%	7	5	40.0%	27	35	-22.9%
Intimidation/Threatening	0	0		1	-100.0%	5	3	66.7%	22	29	-24.1%
Weapons Violation	1	0		0		1	0		6	14	-57.1%
Total:	4	0		4	0.0%	16	15	6.7%	74	137	-46.0%
Motor Vehicle Stops	0	7	-100.0%	1	-100.0%	1	32	-96.9%	65	141	-53.9%
Confirmed Shots Fired	1	0		0		1	0		4	2	100.0%

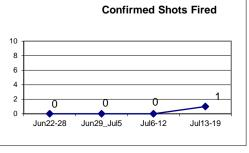


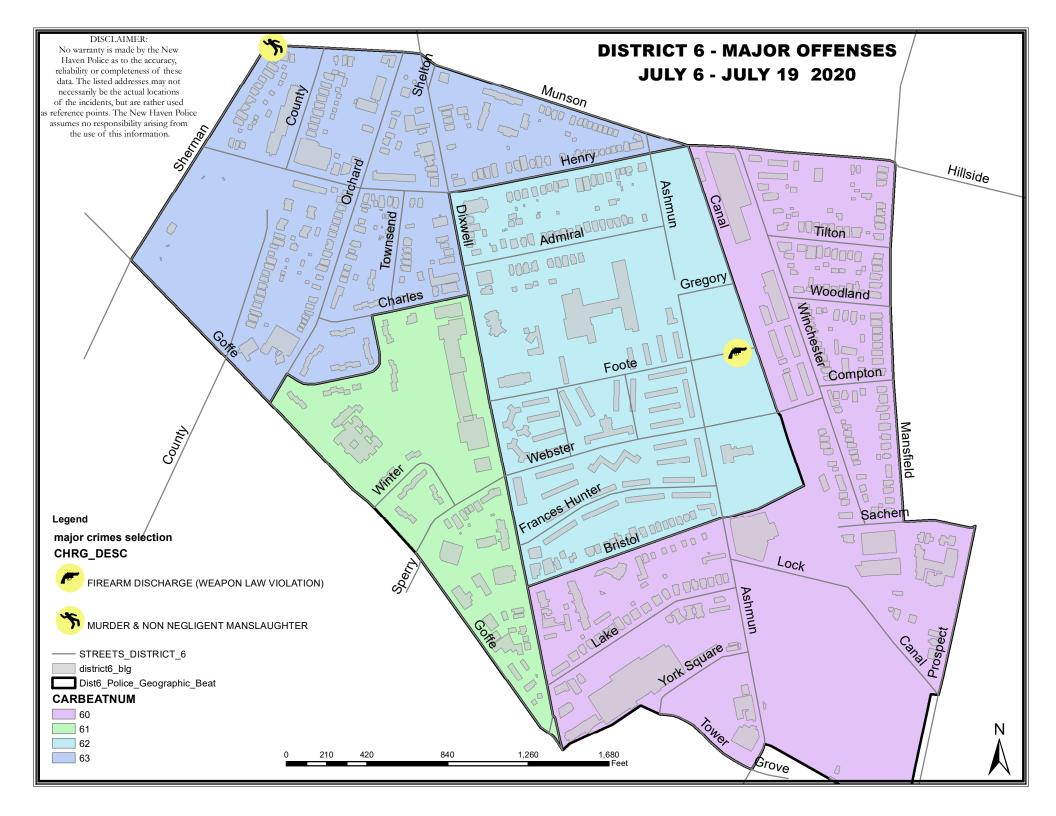












		ISTRICT 6 - MAJOR CRIMES BETWEEN JULY 6 AND JULY 19 2020								
CASE#	CHRG_DESC	PREM_DESC	ADDRESS	DATE	TIME	DOW	DIST			
20024573	FIREARM DISCHARGE (WEAPON LAW V	STREET/HIGHWAY/ALLE	11 FOOTE ST	20200717	2151	FRI	6			
20024299	MURDER & NON NEGLIGENT MANSLAU	STREET/HIGHWAY/ALLE	354 MUNSON ST	20200714	1805	TUE	6			

Current Week 7/13/2020 7/19/2020 (Monday-Sunday) to **Prior Week** 7/6/2020 7/12/2020 (Prior Week) to Last 4 Weeks 6/22/2020 7/19/2020 (28 Day Period) to Year to Date (YTD) 7/19/2020 1/1/2020 to

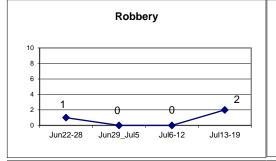


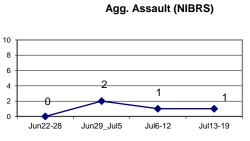
Each period is compared to the same period in the previous year.

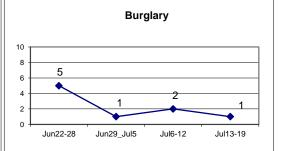
DISTRICT 7 - NEWHALLVILLE

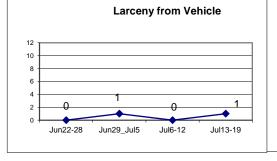
Incident Reports

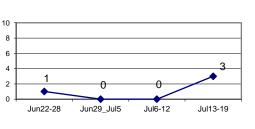
	V	Veek to Da	te	Prior	Week	•	28 days			Year to Dat	е
VIOLENT CRIME:	2020	2019	Cng	2020	Cng	2020	2019	Cng	2020	2019	Cng
Murder Victims	0	0		0		0	0		0	0	
Felony Sex. Assault	0	1	-100.0%	0		0	1	-100.0%	0	4	-100.0%
Robbery with Firearm	2	0		0		2	0		11	7	57.1%
Other Robbery	0	1	-100.0%	0		1	2	-50.0%	15	7	114.3%
Assault with Firearm Victims	2	0		1	100.0%	4	1	300.0%	11	10	10.0%
Agg. Assault (NIBRS)	1	1	0.0%	1	0.0%	4	8	-50.0%	25	55	-54.5%
Total:	5	3	66.7%	2	150.0%	11	12	-8.3%	62	83	-25.3%
PROPERTY CRIME:											
Burglary	1	2	-50.0%	2	-50.0%	9	7	28.6%	45	43	4.7%
MV Theft	3	4	-25.0%	0		4	10	-60.0%	45	38	18.4%
Larceny from Vehicle	1	5	-80.0%	0		2	26	-92.3%	55	87	-36.8%
Other Larceny	3	10	-70.0%	8	-62.5%	19	17	11.8%	146	134	9.0%
Total:	8	21	-61.9%	10	-20.0%	34	60	-43.3%	291	302	-3.6%
OTHER CRIME:											
Simple Assault	3	6	-50.0%	1	200.0%	13	24	-45.8%	66	142	-53.5%
Prostitution	0	0		0		0	0		0	0	
Drugs & Narcotics	0	3	-100.0%	1	-100.0%	1	13	-92.3%	66	64	3.1%
Vandalism	4	7	-42.9%	8	-50.0%	22	26	-15.4%	168	191	-12.0%
Intimidation/Threatening	3	2	50.0%	9	-66.7%	21	6	250.0%	139	76	82.9%
Weapons Violation	0	0		0		0	7	-100.0%	27	58	-53.4%
Total:	10	18	-44.4%	19	-47.4%	57	76	-25.0%	466	531	-12.2%
Motor Vehicle Stops	1	47	-97.9%	1	0.0%	4	160	-97.5%	658	1079	-39.0%
Confirmed Shots Fired	3	1	200.0%	0		4	2	100.0%	18	23	-21.7%

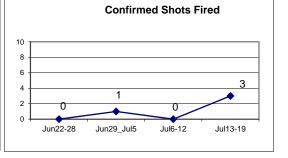


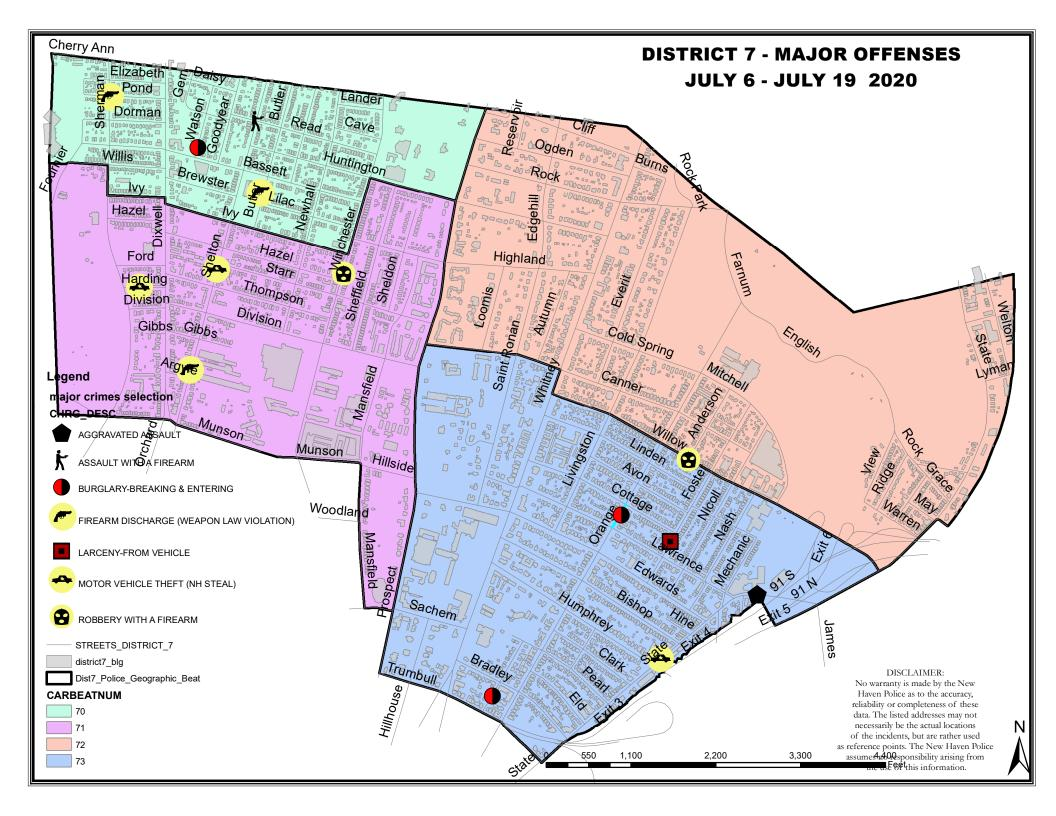












		DISTRICT 7 - MAJOR CRIMES BET	TWEEN JULY 6 AND JULY	19 2020			
CASE#	CHRG_DESC	PREM_DESC	ADDRESS	DATE	TIME	DOW	DIST
20024117	AGGRAVATED ASSAULT	PARKING LOT / GARAGE	1070 STATE ST	20200712	2216	SUN	7
20024125	ASSAULT WITH A FIREARM	STREET/HIGHWAY/ALLEYWAY	SHELTON AVE & READ S'	20200713	0055	MON	7
20024071	BURGLARY-BREAKING & ENTERING	CHURCH/SYNAGOGUE /TEMPLE	15 LINCOLN ST	20200712	1411	SUN	7
20024073	BURGLARY-BREAKING & ENTERING	RESIDENCE/HOME	13 WATSON ST	20200712	1503	SUN	7
20024350	BURGLARY-BREAKING & ENTERING	RESIDENCE/HOME	693 ORANGE ST, APT402	20200715	0747	WED	1
20024141	FIREARM DISCHARGE (WEAPON LAW	STREET/HIGHWAY/ALLEYWAY	80 SHELTON AVE	20200713	0928	MON	7
20024328	FIREARM DISCHARGE (WEAPON LAW	STREET/HIGHWAY/ALLEYWAY	42 BUTLER ST	20200714	2323	TUE	7
20024581	FIREARM DISCHARGE (WEAPON LAW	STREET/HIGHWAY/ALLEYWAY	64 POND ST	20200717	2101	FRI	7
20024149	LARCENY-FROM VEHICLE	PARKING LOT / GARAGE	58 FOSTER ST	20200713	1004	MON	7
20024162	MOTOR VEHICLE THEFT (NH STEAL)	PARKING LOT / GARAGE	904 STATE ST	20200713	1326	MON	7
20024673	MOTOR VEHICLE THEFT (NH STEAL)	STREET/HIGHWAY/ALLEYWAY	200 SHELTON AVE	20200718	1852	SAT	7
20024733	MOTOR VEHICLE THEFT (NH STEAL)	RESIDENCE/HOME	33 HARDING PL	20200719	1157	SUN	7
20024406	ROBBERY WITH A FIREARM	STREET/HIGHWAY/ALLEYWAY	188 WILLOW ST	20200715	2043	WED	7
20024774	ROBBERY WITH A FIREARM	STREET/HIGHWAY/ALLEYWAY	603 WINCHESTER AVE	20200719	2218	SUN	7

(Monday-Sunday) **Current Week** 7/13/2020 to 7/19/2020 7/12/2020 (Prior Week) **Prior Week** 7/6/2020 to **Last 4 Weeks** (28 Day Period) 6/22/2020 to 7/19/2020 7/19/2020 Year to Date (YTD) 1/1/2020 to

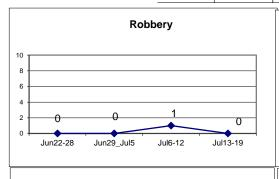


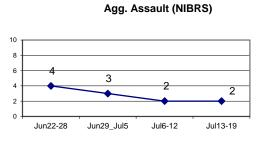
Each period is compared to the same period in the previous year.

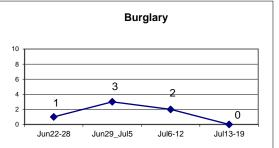
DISTRICT 8 - FAIR HAVEN

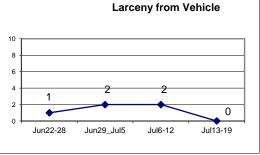
Incident	Rei	ports
----------	-----	-------

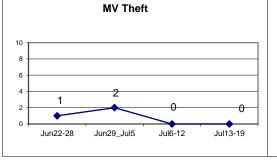
					!	ncident Rep	orts					
	V	Veek to Dat	te	Prior	Week		28 days			Year to Date)	
VIOLENT CRIME:	2020	2019	Cng	2020	Cng	2020	2019	Cng	2020	2019	Cng	
Murder Victims	0	0		0		0	0		1	0		
Felony Sex. Assault	0	0		0		0	1	-100.0%	1	2	-50.0%	
Robbery with Firearm	0	1	-100.0%	0		0	1	-100.0%	5	10	-50.0%	
Other Robbery	0	0		1	-100.0%	1	4	-75.0%	19	22	-13.6%	
Assault with Firearm Victims	1	0		2	-50.0%	3	1	200.0%	9	5	80.0%	
Agg. Assault (NIBRS)	2	3	-33.3%	2	0.0%	11	10	10.0%	37	69	-46.4%	
Total:	3	4	-25.0%	5	-40.0%	15	17	-11.8%	72	108	-33.3%	
PROPERTY CRIME:												
Burglary	0	2	-100.0%	2	-100.0%	6	8	-25.0%	37	54	-31.5%	
MV Theft	0	4	-100.0%	0		3	15	-80.0%	34	54	-37.0%	
Larceny from Vehicle	0	3	-100.0%	2	-100.0%	5	6	-16.7%	60	48	25.0%	
Other Larceny	4	7	-42.9%	6	-33.3%	22	28	-21.4%	114	151	-24.5%	
Total:	4	16	-75.0%	10	-60.0%	36	57	-36.8%	245	307	-20.2%	
OTHER CRIME:												
Simple Assault	1	9	-88.9%	1	0.0%	14	30	-53.3%	100	187	-46.5%	
Prostitution	0	0		0		0	0		0	0		
Drugs & Narcotics	2	5	-60.0%	1	100.0%	3	15	-80.0%	76	141	-46.1%	
Vandalism	2	8	-75.0%	7	-71.4%	14	22	-36.4%	155	182	-14.8%	
Intimidation/Threatening	5	4	25.0%	6	-16.7%	18	8	125.0%	143	90	58.9%	
Weapons Violation	1	3	-66.7%	2	-50.0%	4	8	-50.0%	32	45	-28.9%	
Total:	11	29	-62.1%	17	-35.3%	53	83	-36.1%	506	645	-21.6%	
Motor Vehicle Stops	2	12	-83.3%	2	0.0%	5	61	-91.8%	395	639	-38.2%	
Confirmed Shots Fired	0	0		2	-100.0%	2	3	-33.3%	16	7	128.6%	



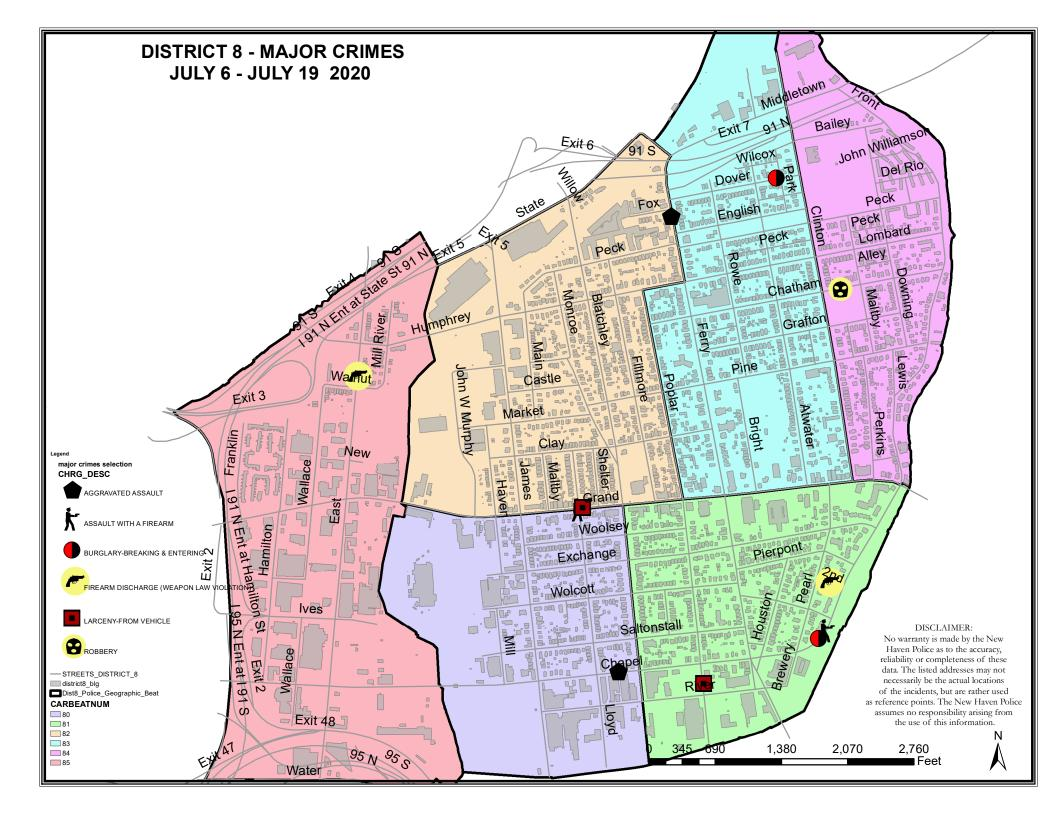












		DISTRICT 8 - MAJOR CRIMES B	ETWEEN JULY 6 AND JULY 19 2020				
CASE#	CHRG_DESC	PREM_DESC	ADDRESS	DATE	TIME	DOW	DIST
20024303	AGGRAVATED ASSAULT	STREET/HIGHWAY/ALLEYWAY	632 FERRY ST	20200714	1901	TUE	8
20024624	AGGRAVATED ASSAULT	RESIDENCE/HOME	183 CHAPEL ST	20200718	0614	SAT	8
20023395	ASSAULT WITH A FIREARM	STREET/HIGHWAY/ALLEYWAY	GRAND AVE & LLOYD ST	20200706	0107	MON	8
20023959	ASSAULT WITH A FIREARM	FIELD/WOODS	39 FRONT ST	20200711	1431	SAT	8
20023661	BURGLARY-BREAKING & ENTERIN	RESIDENCE/HOME	141 DOVER ST, BSMT	20200708	2012	WED	8
20023831	BURGLARY-BREAKING & ENTERIN	RESIDENCE/HOME	1 FRONT ST, APT109	20200710	0850	FRI	8
20023480	LARCENY-FROM VEHICLE	PARKING LOT / GARAGE	75 POPLAR ST	20200707	0711	TUE	8
20023501	LARCENY-FROM VEHICLE	PARKING LOT / GARAGE	337 GRAND AVE	20200707	1317	TUE	8
20024037	FIREARM DISCHARGE (WEAPON L	STREET/HIGHWAY/ALLEYWAY	39 2ND ST	20200712	0332	SUN	8
20024104	FIREARM DISCHARGE (WEAPON L	STREET/HIGHWAY/ALLEYWAY	487 EAST ST	20200712	2017	SUN	8
20023442	ROBBERY	PARK/PLAYGROUND	90 CHATHAM ST	20200706	1655	MON	8

(Monday-Sunday) **Current Week** 7/13/2020 7/19/2020 to **Prior Week** 7/6/2020 7/12/2020 (Prior Week) to Last 4 Weeks 6/22/2020 7/19/2020 (28 Day Period) to Year to Date (YTD) 1/1/2020 7/19/2020 to

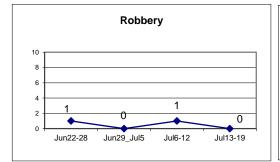


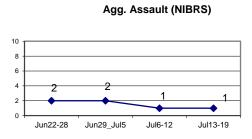
Each period is compared to the same period in the previous year.

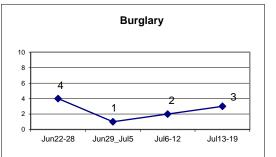
DISTRICT 9 - EAST SHORE

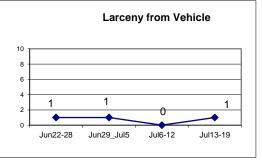
		ports

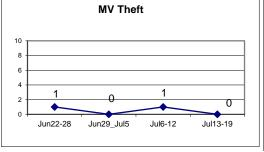
	Week to Date Prior Week					icident Kep			Year to Date			
	'	week to Da	te	Prior	vveek		28 days			Year to Date	9	
VIOLENT CRIME:	2020	2019	Cng	2020	Cng	2020	2019	Cng	2020	2019	Cng	
Murder Victims	0	0		0		0	0		2	1	100.0%	
Felony Sex. Assault	0	0		0		0	1	-100.0%	3	4	-25.0%	
Robbery with Firearm	0	0		0		0	0		4	2	100.0%	
Other Robbery	0	0		1	-100.0%	2	1	100.0%	5	9	-44.4%	
Assault with Firearm Victims	1	0		2	-50.0%	3	0		9	4	125.0%	
Agg. Assault (NIBRS)	1	1	0.0%	1	0.0%	6	6	0.0%	24	47	-48.9%	
Total:	2	1	100.0%	4	-50.0%	11	8	37.5%	47	67	-29.9%	
PROPERTY CRIME:												
Burglary	3	1	200.0%	2	50.0%	10	12	-16.7%	36	48	-25.0%	
MV Theft	0	1	-100.0%	1	-100.0%	2	7	-71.4%	41	60	-31.7%	
Larceny from Vehicle	1	2	-50.0%	0		3	11	-72.7%	41	53	-22.6%	
Other Larceny	16	10	60.0%	9	77.8%	52	39	33.3%	324	285	13.7%	
Total:	20	14	42.9%	12	66.7%	67	69	-2.9%	442	446	-0.9%	
OTHER CRIME:												
Simple Assault	1	5	-80.0%	4	-75.0%	14	16	-12.5%	65	118	-44.9%	
Prostitution	0	0		0		0	0		0	0		
Drugs & Narcotics	1	2	-50.0%	1	0.0%	4	5	-20.0%	37	88	-58.0%	
Vandalism	4	8	-50.0%	2	100.0%	13	28	-53.6%	108	175	-38.3%	
Intimidation/Threatening	9	2	350.0%	8	12.5%	29	10	190.0%	179	85	110.6%	
Weapons Violation	0	0		2	-100.0%	2	1	100.0%	34	23	47.8%	
Total:	15	17	-11.8%	17	-11.8%	62	60	3.3%	423	489	-13.5%	
Motor Vehicle Stops	1	60	-98.3%	2	-50.0%	5	142	-96.5%	315	729	-56.8%	
Confirmed Shots Fired	1	0		0		1	0		12	9	33.3%	

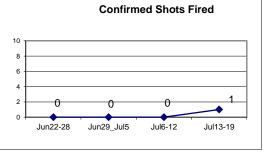


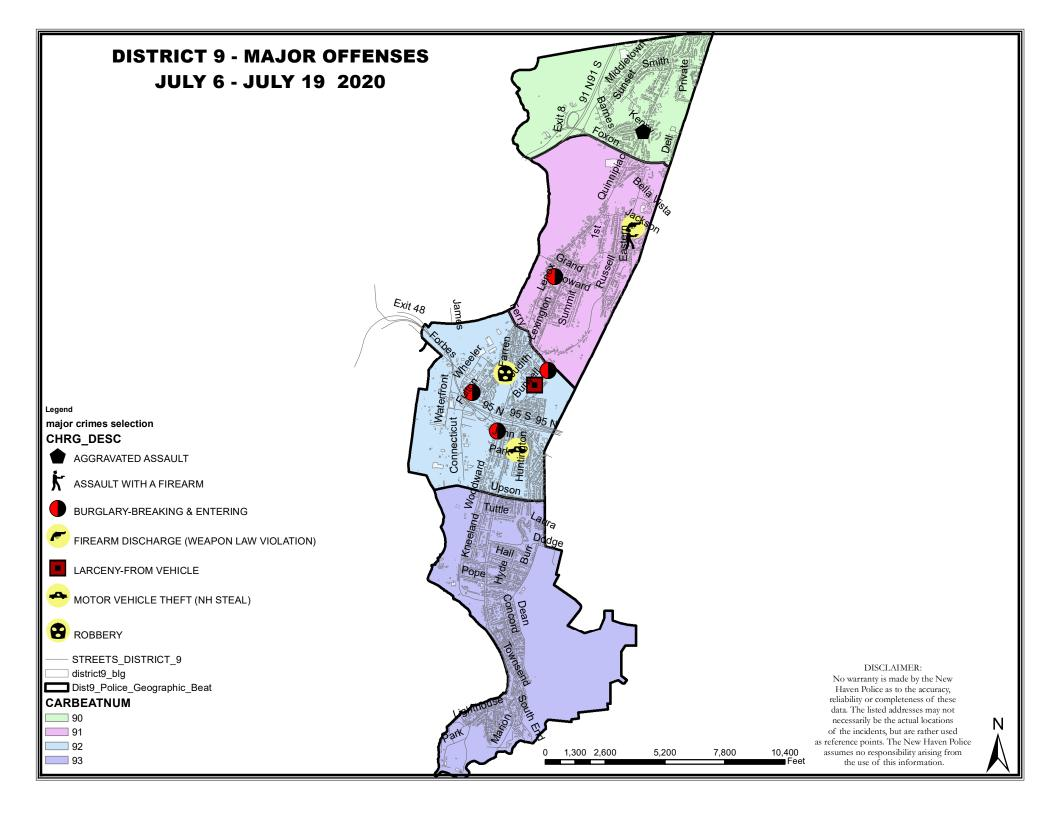












		DISTRICT 9 - MAJOR CRIMES BETWEEN JULY 6 AND JULY 19 2020					
CASE#	CHRG_DESC	PREM_DESC	ADDRESS	DATE	TIME	DOW	DIST
20023919	AGGRAVATED ASSAULT	RESIDENCE/HOME	1361 QUINNIPIAC AVE, APTA	20200710	2317	FRI	9
20024505	ASSAULT WITH A FIREARM	PARKING LOT / GARAGE	BOUCHET LN & EASTERN ST	20200716	2244	THU	9
20023474	BURGLARY-BREAKING & ENTERING	RESIDENCE/HOME	210 BURWELL ST	20200707	0238	TUE	9
20024022	BURGLARY-BREAKING & ENTERING	RESIDENCE/HOME	44 KENDALL ST, APT1	20200712	0008	SUN	9
20024301	BURGLARY-BREAKING & ENTERING	RESIDENCE/HOME	711 WOODWARD AVE	20200715	1959	WED	9
20024457	BURGLARY-BREAKING & ENTERING	RESIDENCE/HOME	210 BURWELL ST, APT1	20200716	1328	THU	9
20024617	BURGLARY-BREAKING & ENTERING	RESIDENCE/HOME	291 LENOX ST	20200717	2322	FRI	9
20024342	FIREARM DISCHARGE (WEAPON LAW	RESIDENCE/HOME	98 JACKSON LN	20200715	0249	WED	9
20024402	LARCENY-FROM VEHICLE	RESIDENCE/HOME	127 BURWELL ST, FL01	20200715	1957	WED	9
20023872	MOTOR VEHICLE THEFT (NH STEAL)	STREET/HIGHWAY/ALLEYWAY	FROST ST & BEACON AVE	20200710	1112	FRI	9
20023654	ROBBERY	RESIDENCE/HOME	70 FAIRMONT AVE, 106A	20200708	1932	WED	9

Current Week 7/13/2020 7/19/2020 (Monday-Sunday) to **Prior Week** 7/12/2020 (Prior Week) 7/6/2020 to Last 4 Weeks (28 Day Period) 6/22/2020 to 7/19/2020 Year to Date (YTD) 1/1/2020 7/19/2020 to

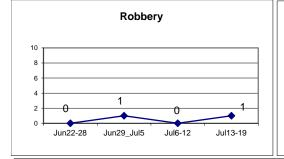


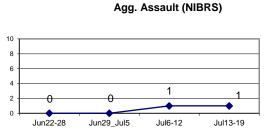
Each period is compared to the same period in the previous year.

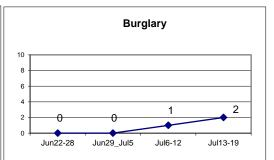
DISTRICT 10 - BEAVER HILL

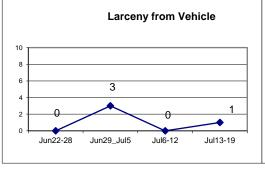
Incident Reports

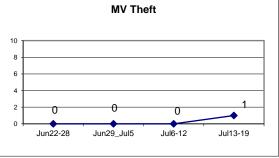
	Week to Date			Prior Week		28 days			Year to Date		
VIOLENT CRIME:	2020	2019	Cng	2020	Cng	2020	2019	Cng	2020	2019	Cng
Murder Victims	1	0		0		1	1	0.0%	2	3	-33.3%
Felony Sex. Assault	0	0		0		0	0		2	0	
Robbery with Firearm	0	1	-100.0%	0		1	2	-50.0%	8	3	166.7%
Other Robbery	1	1	0.0%	0		1	3	#VALUE!	14	9	55.6%
Assault with Firearm Victims	1	0		0		2	1	100.0%	5	5	0.0%
Agg. Assault (NIBRS)	1	1	0.0%	1	0.0%	2	8	-75.0%	19	35	-45.7%
Total:	4	3	33.3%	1	300.0%	6	15	-60.0%	50	55	-9.1%
PROPERTY CRIME:											
Burglary	2	1	100.0%	1	100.0%	3	4	-25.0%	19	21	-9.5%
MV Theft	1	1	0.0%	0		1	3	-66.7%	41	35	17.1%
Larceny from Vehicle	1	3	-66.7%	0		4	9	-55.6%	23	38	-39.5%
Other Larceny	3	4	-25.0%	3	0.0%	14	12	16.7%	99	93	6.5%
Total:	7	9	-22.2%	4	75.0%	22	28	-21.4%	182	187	-2.7%
OTHER CRIME:											
Simple Assault	1	1	0.0%	1	0.0%	5	11	-54.5%	35	71	-50.7%
Prostitution	0	0		0		0	0		0	0	
Drugs & Narcotics	1	1	0.0%	0		1	5	-80.0%	22	52	-57.7%
Vandalism	4	5	-20.0%	9	-55.6%	22	20	10.0%	88	86	2.3%
Intimidation/Threatening	4	3	33.3%	2	100.0%	16	9	77.8%	84	55	52.7%
Weapons Violation	1	1	0.0%	1	0.0%	2	3	-33.3%	13	23	-43.5%
Total:	11	11	0.0%	13	-15.4%	46	48	-4.2%	242	287	-15.7%
Motor Vehicle Stops	6	17	-64.7%	1	500.0%	8	78	-89.7%	557	688	-19.0%
Confirmed Shots Fired	0	0		1	-100.0%	2	0		8	4	100.0%

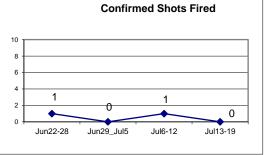


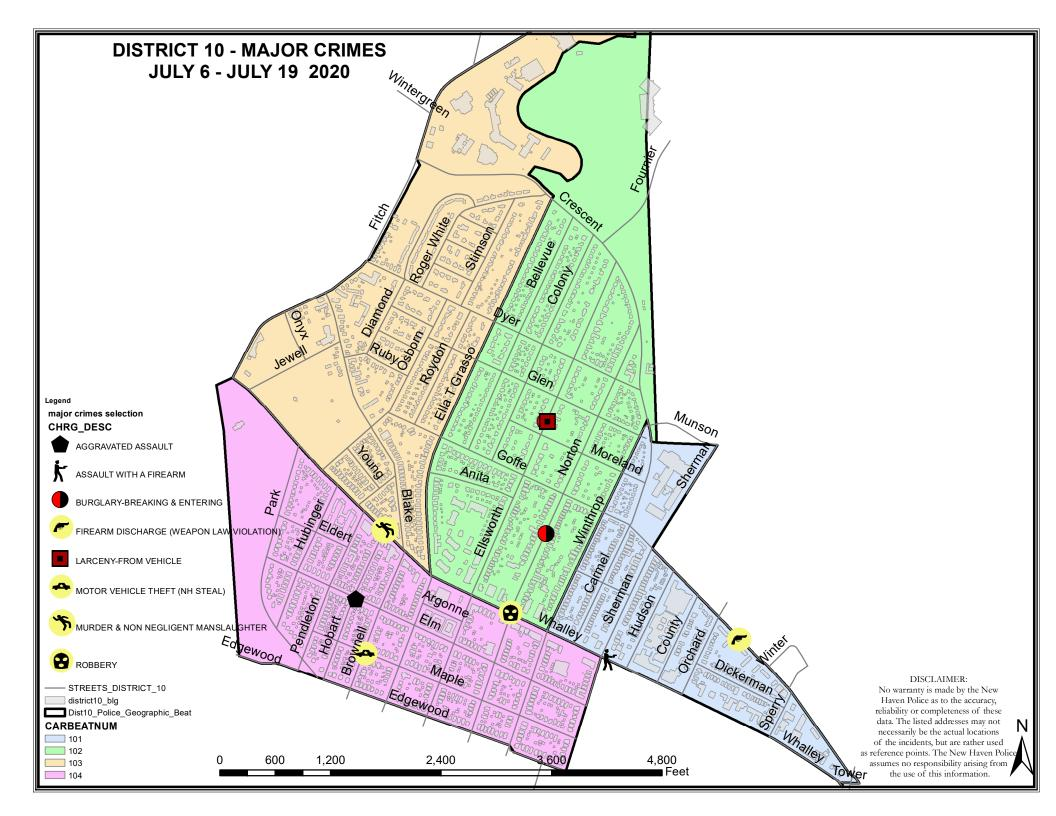












		DISTRICT 10 - MAJOR CRIMES					
CASE#	CHRG_DESC	PREM_DESC	ADDRESS	DATE	TIME	DOW	DIST
20023960	AGGRAVATED ASSAULT	RESIDENCE/HOME	920 ELM ST, FL02	20200711	1327	SAT	10
20024610	ASSAULT WITH A FIREARM	CONVENIENCE STORE	285 WHALLEY AVE	20200718	0145	SAT	10
20023589	BURGLARY-BREAKING & ENTERING	RESIDENCE/HOME	495 ELLSWORTH AVE	20200708	1001	WED	10
20024288	BURGLARY-BREAKING & ENTERING	RESIDENCE/HOME	494 ELLSWORTH AVE	20200714	1537	TUE	10
20024238	BURGLARY-BREAKING & ENTERING	RESIDENCE/HOME	331 NORTON ST	20200714	0539	TUE	10
20023678	FIREARM DISCHARGE (WEAPON LAW V	PARKING LOT / GARAGE	200 GOFFE ST	20200709	0204	THU	10
20024290	LARCENY-FROM VEHICLE	STREET/HIGHWAY/ALLEYWAY	495 ELLSWORTH AVE	20200714	1723	TUE	10
20024499	MOTOR VEHICLE THEFT (NH STEAL)	RESIDENCE/HOME	210 MAPLE ST	20200717	1646	FRI	10
20024324	MURDER & NON NEGLIGENT MANSLAU	CONVENIENCE STORE	WHALLEY AVE & HOBART	20200714	2211	TUE	10
20024314	ROBBERY	STREET/HIGHWAY/ALLEYWAY	WHALLEY AVE & NORTON	20200714	2030	TUE	10